

USER MANUAL FOR

Watershed Development Component (WDC) – Pradhan Mantri Krishi Sinchayee Yojana (PMKSY) 2.0



Department of Land Resources Ministry of Rural Development Government of India

Prepared by NATIONAL INFORMATICS CENTRE MINISTRY OF ELECTRONICS AND INFORMATION TECHNOLOGY GOVT.OF INDIA

Web Portal - http://wdcpmksy.dolr.gov.in



Contents

1. Introduction	6
1.1 Audience	6
1.2 Purpose of this document	6
1.3 Document Organization	6
1.4 Definitions/Glossary	7
1.5 Problem Reporting	7
2. Brief Overview	8
2.1 Introduction	8
2.2 Features:	9
2.3 Target Users	9
3. General Workflow	11
3.1 DoLR stake holder:	11
3.2 SLNA stake holder:	11
3.3 SLNA Admin stake holder:	11
3.4 WCDC stake holder:	11
3.5 PIA stake holder:	11
4. User Module:	12
4.1 Creating a New User:	13
4.2 Creating a DoLR User:	14
4.3 Creating a SLNA User:	15
4.4 Creating a WCDC User:	16
4.5 Creating a PIA User:	17
5. SLNA User- (User Module)	18
5.1 Add Activities of Physical Action Plan to Completed Projects	
5.2 Update Activities of Physical Action Plan to Completed Projects	20
6. SLNA Admin User- (User Module)	21
6.1 New User Registration (Live Site)	21
6.2 New User Registration (Testing Site)	25
6.3 Project Assigned	29

	6.4 Change Password of WCDC/PIA	30
	6.5 Add Project to Existing Users	31
	6.6 User Profile Updation	31
	6.7 Uploading of Documents	32
	6.8 District approval Required	33
	6.9 Activate Villages	34
	6.10 Details of Active/Inactive Users	35
	6.11 Add/View Details of Physical Plan Other Activities Sub-Category	36
7	. Project Module	
	7.1 Add Projects	37
	7.2 List of Projects to Finalized	38
	7.3 Year wise List of Sanctioned Projects Report	39
	7.4 Add Project Location	40
	7.5 Add Watershed Committee	41
	7.6 Mapping of Village and Watershed Committee	42
	7.7 Add Project Location to Complete Projects	43
	7.8 Mapping of new villages with Watershed Committee	44
	7.9 Status of Project Preparedness	45
	7.10 Add/View State Profile (SLNA User)	46
	7.11 Add Details of Training (SLNA User)	47
8	. Baseline Survey (Module)	
	8.1 Add Baseline Survey Plot wise	48
	8.2 Finalization of Baseline Survey Village wise	52
	8.3 Add Micro Irrigation Area details	53
	8.4 Add Existing Self Help Group (SHG)	54
	8.5 Add Existing Farmer Producer Organization (FPO)	55
	8.6 Add Ground Water Table (At the time of Baseline Survey)	56
9	Physical Action Plan & Achievement (Module)	
	9.1 Create Physical Annual Action Plan (As per DPR)	56
	9.2 Physical Annual Action Plan (WCDC Level for Approval)	
	9.3 Physical Annual Action Plan (SLNA Level for Approval)	
	9.4 Create Work Id	

9.5 Work Id (WCDC Level for Approval)	61
9.6 Work Id (SLNA Level for Approval)	62
9.7 Status of Work Id	63
9.8 Add/View Physical Achievement	64
9.9 Physical Achievement (WCDC Level for Approval)	65
9.10 Physical Achievement (SLNA Level for Approval)	66
9.11 Add Quarterly Target	67
9.12 Quarterly Target (SLNA Level for Approval)	69
10. Progress during Project Implementation (Module)	70
10.1 Updation of Plot-wise Details	70
10.2 Add details of Ground Water Table	71
10.3 Add details of additional Parameter of Outcome	72
10.4 Add Newly Created Self Help Group (SHGs)	74
10.5 Add User Group (UGs)	75
10.6 Add Newly Created Farmer Producer Organization (FPOs)	76
10.7 Add Livelihood Activities	77
10.8 Add Production System	78
10.9 Add Entry Point Activities (EPA)	79
10.10 Create Work-Id (Entry Point Activities (EPA)	80
10.11 Create Work-Id (Livelihood Activities)	81
10.12 Create Work-Id (Production System)	82
10.13 View the forwarded procedure of EPA/Livelihood/Production System	83
10.14 EPA/Livelihood/Production System (WCDC Level for Approval)	84
10.15 Head Wise Work-ids Status	85
10.16 Month-wise Updation Status of Baseline Plot-wise details	86
10.17 Baseline Monthly Status (WCDC Level for Approval)	89
10.18 Baseline Monthly Status (SLNA Level for Approval)	
11. Reports	91
11. 1 Format P1- Year wise List of Sanctioned Projects	92
11. 2 Format P2- Project Location Details	93
11. 3 Format SB1- State wise details of Baseline Survey	94
11. 4 Format SB2- Net treatable area in State	

11. 5 Format T1- Physical Action Plan of a Project Periodically	96
11. 6 Format A2- Physical Achievement of Activities/Work	98
11. 7 Format A1- Physical Target/Achievement of Projects in a Year (Month Wise)	99
11. 8 Format O2- Project wise Ground Water Table	101
11. 9 Format O4- State wise details of Baseline Survey VS Outcome	102
11. 10 Format O3- State wise Plot wise Outcome details	103
11. 11 Format OT3- State wise List of training Created at SLNA/WCDC/PIA and WC Level	104
11. 12 Format OT5- State wise details of Livelihood Activities for the Asst-less Person	104
11. 13 Format OT5- State wise details of Production System	105
11. 14 Format OT5- State wise details of Entry point Activities (EPAs)	105
11. 15 Format OT6- State wise details of User Group (UGs)	106
11. 16 Format OT6- State wise details of Self Help Group (SHGs)	106
11. 17 Format OT4- State wise details of Farmer Producer Organisation (FPOs)	107
11. 18 Format OT2- List of Account Created at WCDC Level	107
11. 19 Format OT2- List of Account Created at Project (PIA) Level	108
11. 20 Format OT1- To View Best Practices/Innovations/Success Stories Uploaded by States	108
12. DoLR Support)9
13. NIC Support	0

1. Introduction

1.1 Audience

This document is meant for all those stakeholders who are associated with WDC-PMKSY 2.0 Management Information System (WDC-PMKSY 2.0 MIS). MIS software is a web based system which can be accessed from anywhere anytime. An Internet Browser with Internet connectivity is only required to access the MIS software. The URL address to access the MIS software online is **http://wdcpmksy.dolr.gov.in** where each stake holders will enter the data related to WDC – PMKSY 2.0 projects with respect to their domain. The software is a workflow based system where participation of each stake holders is must.

A separate site, which is replica of original site, has also been made operational for the practice purpose for all the stakeholders. We may call this site as practice site. The purpose of practice site is to familiar fully with the WDC-PMKSY 2.0 MIS software before feeding the data on the original site. The URL address to access the practice site is <u>http://wdcpmksy.dolr.gov.in/TEST</u>. Users can access the site from any network at any time.

1.2 Purpose of this document

This document attempts to describe the operational aspects of WDC-PMKSY 2.0 MIS **software** with a view to assist all those who will be using the software. The document provides step-wise instructions for handling various aspects of the software with visual screens for easy and better understanding.

1.3 Document Organization

The document is divided into seven chapters.

Chapter 1: **Introduction** – This Chapter provides an Introduction about purpose of the document, how to access WDC-PMKSY 2.0 MIS software and contact address for reporting the problems encountered, if any, while using the software or related with this document.

Chapter 2: Brief Overview – This Chapter gives an overview of the WDC-PMKSY 2.0 Programme, about WDC-PMKSY 2.0 MIS and target users.

Chapter 3: General Workflow - This Chapter provides a description about the workflow of WDC-PMKSY 2.0 MIS software.

Chapter 4: User Module – This Chapter provides a initial process of WDC-PMKSY 2.0 MIS system. It explains how the user can be register for each stake holder.

Chapter 5: SLNA Admin- User Module – This Chapter provides an initial process of WDC-PMKSY 2.0 MIS system. It explains how the user is created and assigned to different roles for which they are responsible i.e. how to get user id /password for each user. The role of SLNA Administrator has been described in this chapter.

Chapter 6: Project Module - This chapter provides how the project nomenclature and basic details related to projects may be entered by different stake holders.

Chapter 7: Baseline Survey - This chapter provides how the baseline survey data may be captured and entered by Project implementing Agency.

Chapter 8: Plan and Achievement - This chapter provides about how to enter the Physical action Plan / Achievements related to projects and create the Work id with the flow of processes from different stake holders.

Chapter 9: Progress During Project Implementation - This chapter provides about how to update the Plot wise data, if any change due to watershed activities in the project area. Some additional outcome parameter and other details has also been discussed in this chapter.

1.4 Definitions/Glossary

This section gives a glossary of terms used in the rest of the document.

Term	Description
WDC-PMKSY 2.0 MIS	Watershed Development Component (WDC) – Pradhan Mantri Krishi Sinchayee Yojana 2.0 Management Information System
DOLR	Department of Land and Resources
SLNA	State Level Nodal Agency
WCDC	Watershed Cell-cum-Data Centre
ΡΙΑ	Project Implementing Agency
GP	Gram Panchayat
WC	Watershed Committee

1.5 Problem Reporting

In case of any problem related to the software or to this document, please write an E-mail to support-wdcpmksy@nic.in, 011-24360593

2. Brief Overview

2.1 Introduction

The Department of Land Resources (DoLR) was earlier implementing three area development programmes namely Drought Prone Area Programme (DPAP), Desert Development Programme (DDP) and Integrated Wastelands Development Programme (IWDP) on watershed basis. These three programmes were integrated and consolidated into a single modified programme called the Integrated Watershed Management Programme (IWMP) with effect from 26.02.2009. Department of Land Resources has sanctioned 8214 watershed development projects in 28 States (except Goa) [during the period 2009-10 to 2014-15] (now 27 States and 2 Union Territories of Jammu & Kashmir and Ladakh) covering an area of about 39.07 million hectare, under Integrated Watershed Management Programme (IWMP) for development of rainfed and degraded areas. The activities undertaken, *inter alia*, include ridge area treatment, drainage line treatment, soil and moisture conservation, rainwater harvesting, nursery raising, afforestation, horticulture, pasture development, livelihoods for assetless persons, etc. In 2015-16, the IWMP was amalgamated as the Watershed Development Component (WDC) of the Pradhan Mantri Krishi Sinchayee Yojana (PMKSY). Since inception of the scheme, an amount of Rs. 19926.67 crore has been released to the States /UTs as Central share.

The defined life span of WDC-PMKSY got over in March, 2021. However, on the request of various States/UTs and with due approval of the competent authority, the project period has been extended till March, 2022.

The Government has approved the continuation of programme as WDC-PMKSY 2.0 for the period from 2021-22 to 2025-26 with physical target of 4.95 million ha and indicative financial outlay of Rs. 8,134 crore, as the Central share. Under WDC 2.0, a total of 1099 projects have been appraised and sanctioned in 28 States and UT of J &K.

WDC-2.0 shall be implemented according to the Guidelines for New Generation Water which has already been issued to the States /UTs. The main features and the major improvements envisaged in the new guidelines *inter alia* include the following:

- The cost norm of Rs. 28,000/- per ha. for hilly & difficult area, Rs.22,000/- per ha. for other areas and upto Rs. 28,000 per ha. for watershed projects in Integrated Action Plan (IAP) Districts.
- DPR of projects to be based on actual requirement. Per unit cost as proposed from Center, and over & above cost to be met by States through convergence or from their own budget.
- Geo-tagging of all planned activities before implementation, Outcome and impact-oriented and user-focused monitoring (before & after).
- Project period reduced from 4 7 years to 3-5 years.
- Introduction of Farmers Producers Organizations (FPO) right from planning stage of the project.
- Focused efforts on climate change issues.
- Spring-shed development- Introduced as new activity under watershed projects.

- Introduced building Land Resource Inventory at least for 10% of the sanctioned projects.
- Introduced- Participatory Water Budgets is to be carried out one each in pre and post rainy seasons.

Therefore a Management Information System of WDC-PMKSY 2.0 has been developed and deployed which may act as a tool for monitoring of projects sanctioned by DoLR, Govt of India. It captures the basic information related to each project such as Base line Survey details of each project, Financial targets/plan and achievement related to each project, Ground water table. FPOs/SHGs, EPAs/Livelihood/Production system etc. There are different stake holders at each level who will be filling these data online. The stakeholders can also view the flow of action plan/achievement against each project at all levels. A citizen section provides to view the reports available in public domain.

2.2 Features:

WDC-PMKSY 2.0 MIS software is a webbased workflow system that facilitates to cover all the projects sanctioned by DOLR in 27 States and 2 UTs. Financial data would be integrated in MIS from PFMS system along with integration with NRSC 2.0 geo-spatial applications. The key features of the software are :

Workflow and Integration - Captures the workflow of Physical Action Plan/achievements/Work-ID against the projects. WDC-PMKSY2.0 MIS is an integrated system with PFMS and NRSC 2.0 Applications. LGD code has been used for integration between the applications.

Reports - A number of reports are generated to help even a general user in a very effective way. There is a vast range of reports for the ease of the application users. A number of detailed reports are incorporated there.

Availability – The software is web based and is available on 24*7 basis with proper login authentication.

Security - Encrypted password are used and password expiration facility for the continuous wrong entry of the password. WDC-PMKSY2.0 software has been security audited.

2.3 Target Users

WDC-PMKSY 2.0 MIS users include:

- Central Government Departments
- State Government Departments
- Rural Local Bodies
- District-Level Line Departments
- Financial Institutions
- District Planning Committees
- Citizens

In WDC-PMKSY 2.0 MIS there are various Stake holders who would be responsible to enter the data related to WDC-PMKSY 2.0 Projects. These stake holders are : DoLR (Govt. of India) , SLNA, WCDC, PIA. PIA would be responsible to feed the data on behalf of GP and WC.

All the reports related to WDC-PMKSY 2.0 projects would be in the public domain which can be accessed by citizen. The diagram shows the various Users of WDC-PMKSY 2.0 MIS application.

3. General Workflow

WDC-PMKSY 2.0 MIS software is based on workflow system. The information/data flows from one stake holder to another stake holder. In this software, there are different stake holders who have different roles and functions. These stake holders are DoLR, SLNA, WCDC (District), PIA (Project Implementing Agency). User-ID and Password is being provided to each level of stake holders. Different functions associated with each stake holders are described below for which data entry is to be made.

3.1 DoLR stake holder:

- Entry of New project sanctioned to States
- Upload of Success Stories/Best Practice of States

3.2 SLNA stake holder:

- Add State Profile
- Entry of Training/Capacity Building
- Approval/Rejection of Annual Action Plan/Achievement
- Mapping of projects with PFMS transaction at SLNA level

3.3 SLNA Admin stake holder:

- Activation of PIAs account with Userid/Pwd and then assign the project
- Upload of Success Stories/Best Practice of States
- District Approval required in the whole process
- Reset Password of PIA/WCDC level

3.4 WCDC stake holder:

- Approval/Rejection of Annual Action Plan/Achievement
- Approval/Rejection of Work Ids
- Mapping of projects with PFMS transaction at WCDC level

3.5 PIA stake holder:

- Add Project Location and mapping of Watershed Committees
- Add Project preparedness
- Add Baseline Survey i.e. pre-project status
 - Plot wise Details

- Ground Water Table
- Existing SHGs
- Existing FPOs
- Physical Annual Action Plan(as per DPR)
 - Create Work-id along with location
- Physical Achievement of a project related to Watershed Works
 - Status of work id
- Progress during Project implementation/Outcome
 - Updation of Plot wise details
 - Add Ground Water Table (Year wise)
 - Add New SHGs
 - Add New FPOs
 - Add details of User Group
 - Add Livelihood & Microenterprises Activities
 - Add Production System Activities
 - Add Entry Point Activities (EPAs)

4. User Module:

User Management is the initial process of WDC-PMKSY2.0 system. Here user is created and assigned to different roles for which they are responsible. User creation is a very simple process.

For creating a new user follow Registration link on home page. As user clicks on Registration link, New User Registration window will appear.

4.1 Creating a New User:

For creating a new user select the appropriate User type from the drop down and fill the relevant details.

New User Registration							
Jser Type =	State						
Select	Select	~					
Select DoLR	Name ^a						
SLNA WCDC	Name						
PIA NGO							
Department	Designation *						
Department	Designation						
Email ^e	Mobile						
Email Id	Mobile						
Phone(EX: STDCode-Phone Number)	Fax						
Phone	Fax						
Address							
Address	(1) (1) (1) (1) (1) (1) (1) (1) (1) (1)						
Real Property in the second second		Section and a section of the					
Type the characters given in image	C6c C6c	eloret ()					
	ALL DE LA CALLER ALL DE LA	A CONTRACTOR OF THE					

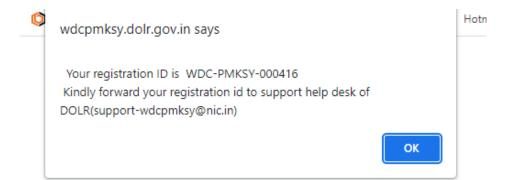
Here in this system there are different types of user.

- **PIA –** This user works on multiple projects for which he/she have permission.
- WCDC- This user works on single district having permission for all projects.
- **SLNA –** This user works on single state.
- **DOLR –** This user works on multiple states.

4.2 Creating a DoLR User:

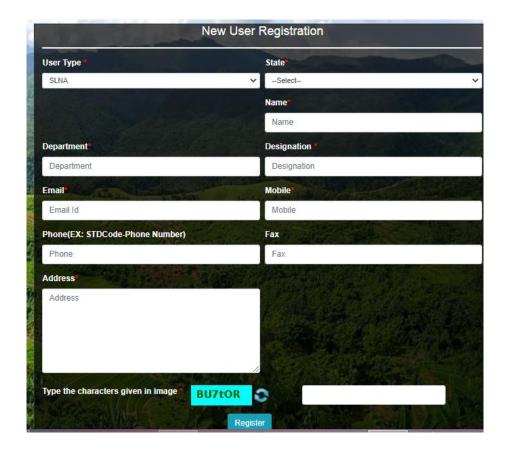
Select the DOLR from the drop down and fill the form as Instructed then select the state(s) for the user listed below. After completing the form click on save button to save the data. Note down the Registration-ID.

Jser Type 🖁	State
DoLR	-Select ANDHRA PRADESH ARUNACHAL PRADESH ASSAM BIHAR CHHATTISGARH
	Name
	Dr CP Reddy
Department	Designation ^a
Department of Land Resources	Senior Additional Commissioner
Email	Mobile
drcpreddy@nic.in	9013088381
Phone(EX: STDCode-Phone Number)	Fax
Phone	Fax
Address	
NBO, <u>Nirman Bhawan</u>	
Type the characters given in image	KOC O



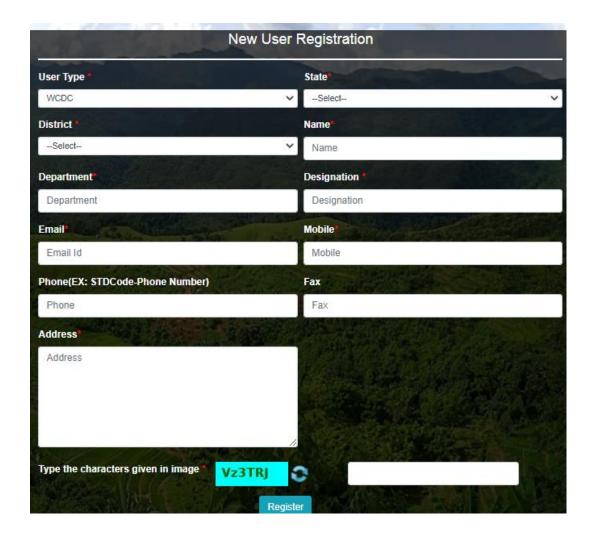
4.3 Creating a SLNA User:

Select the user type 'SLNA' from the drop down and fill the form as Instructed then select the assigned state for the user. After completing the form click on save button to save the data. After saving the record, creating another user or moving back to home page is as same as DOLR user creation process. Note down the Registration-ID.



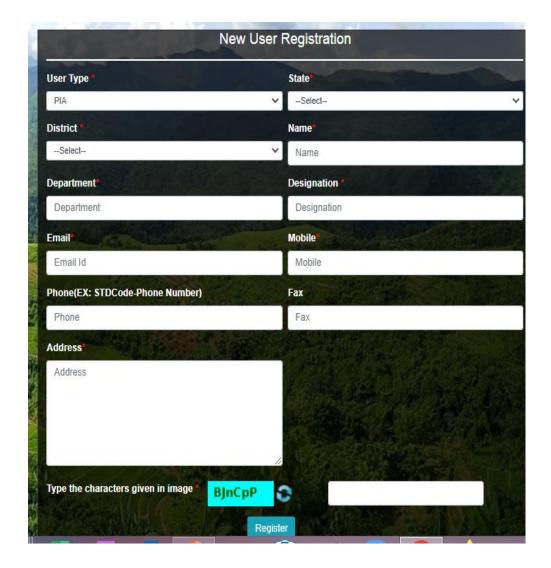
4.4 Creating a WCDC User:

Select the user type 'WCDC' from the drop down and fill the form as Instructed then select the state then district and block(s) for the user from the list. After completing the form click on save button to save the data. After saving the record, creating another user or moving back to home page is as same as DOLR user creation process. Note down the Registration-ID.



4.5 Creating a PIA User:

Select the user type 'PIA' from the drop down and fill the form as Instructed then select the state, district, block and then project(s) of the selected block for the user. After completing the form click on save button to save the data. After saving the record, creating another user or moving back to home page is as same as DOLR user creation process. Note down the Registration-ID.



5. SLNA User- (User Module)

5.1 Add Activities of Physical Action Plan to Completed Projects

- Select project and financial year from the dropdown menu
- Then add list of activity by using the name of head, name of activity dropdown menu and fill plan quantity/Area to be developed
- Click on add new row and repeat the same process for adding more rows
- Keep in mind that heads/activities already existing in the physical action plan cannot be added again
- User can also delete wrongly added PAP data by clicking on delete button
- After that check all the filled physical action plans and save the PAP by clicking on the save button

erite ant	Watershed Development Component-Pra Department of Land Resources (भूमि संसा Ministry of Rural Development(ग्रामीण विक Government of India(भारत सरकार)		E)			Welco	Digital India Pour To Engover
🕂 State Profile a	and Capacity Building <						
🕂 Physical Plan	and Achievement <	Add/View Physical Annual Action Plan View Head	/Activity				
Complete/Reje	ect of Physical Plan	Add Activities of Physical Action	n Plan to Comp	lete P	Project		
Complete/Rej	ect of Work created						
Complete/Rej	ect of Physical Achievement	Projects: PITHORAGARH-WDC - 10 /2023-24		ancial Yea	ir:		~
 Add Activitie Project 	es of Physical Action Plan to Complete	PTHORAGARH-WDC - 1072023-24		023-24			v
	ties of Physical Action Plan to Complete		List of Act	<u>ivity</u>			
Project □ Approval/Reje	ection of Quarterly Target	Name of Head	Name of Acti	vity	Unit (ha/ nos/ Rmt/ Cubic	Plan Quantity/ Area to be	
PFMS	<				meter)	developed	
Reports	<	Area brought under Horticulture	✓ Olericulture	ř	ha	10.3	
		Water Harvesting Structure (New created)	 Amrit Sarovar 	~	nos	20	delete
	Watershed Development Component-Pra Department of Land Resources (भूमि संसा Ministry of Rural Development(ग्रामीण विक Government of India(भारत सरकार)	भारता विभाग)	×			ĺ	Digital India Prome Tis Empower
State Profile a	and Capacity Building		Yes No			Welco	ome, Uttarakhand SLNA(SLN
	and Achievement <		LISE OF ACT	<u>ivity</u>			
	ect of Physical Plan	Name of Head					
	ect of Work created						
	ect of Physical Achievement	Area brought under Horticulture	✓ Olericulture	~	ha	10.3	
	of Physical Action Plan to Complete	Water Harvesting Structure (New created)	✓ Amrit Sarovar	¥	nos	20	delete
	ties of Physical Action Plan to Complete	Add New Row Save					
	ection of Quarterly Target						
PFMS	<		Final List of A	ACTIVITY.		_	
Reports	<	Name of Head				Plan Intity/ Area to be develop	ied
		Area brought under Horticulture			y/Fruticulture ha 200		
		Area brought under Horticulture		Others	ha 11.1		
		Area covered under Soil and Moisture conservation a		Others	ha 10.1		

(3) YouTube (b) YouTube (c) YouTube	Watershed Develop @ Email Web Client St 😒 @Govin Je-Fo Watershed Development: Component-Pradhan Ma Department of Land Resourcess (শুনি संसाधन विभाग Ministry of Rural Development(प्रामीण विकास मंत्रावर Government of India, भारत सरवार))	wdcpmksy.dolr.gov.in says Activities Added successfully !	Ск	joogle Translate	BharatVC	Ű	All Bookmarks All Bookmarks All Ander All Ander
	ind Capacity Building 🤟						
		And Same Same					
			Final List of Act				

View the added heads/activities in the saved final list below

Watershed Development Component-Pradhar Department of Land Resources (भूमि संसाधन दि Ministry of Rural Development(ग्रामीण विकास मं	भाग) (TESTING SITE)			0
ana and Government of India(भारत सरकार)				Welcome
tate Profile and Capacity Building				
Physical Plan and Achievement <	Final List of A	Activity		
Complete/Reject of Physical Plan Complete/Reject of Work created	Name of Head	Name of Activity	Unit	Plan Quantity/ Area to be developed
Complete/Reject of Physical Achievement	Area brought under Horticulture	Pomology/Fruticulture	ha	200
Add Activities of Physical Action Plan to Complete	Area brought under Horticulture	Olericulture	ha	10.3
ject	Area brought under Horticulture	Others	ha	11.1
pdate Activities of Physical Action Plan to Complete	Area covered under Soil and Moisture conservation activities	Others	ha	10.1
pproval/Rejection of Quarterly Target	Water Harvesting Structure (New created)	Farm Ponds	nos	50
FMS <	Water Harvesting Structure (New created)	Others	nos	10
	Area brought under Protective Irrigation (Command area - New created WHS)	Farm ponds	ha	10.2
Reports <	Area brought under Protective Irrigation (Command area - New created WHS) Area brought under Protective Irrigation (Command area - Renovated WHS)	Farm ponds Others		10.2 11.3

5.2 Update Activities of Physical Action Plan to Completed Projects

- After selecting the project and financial year from the dropdown menu, click on the Get Details button
- Update the physical action plan by clicking on the edit button in the physical plan of already existing heads/activities
- Keep in mind that the physical action plan can only be increased, not decreased

						A- A A+	
accile and	Watershed Development Component-Fradha Department of Land Resources (भूमि संसाधन Ministry of Rural Development(प्रामीण विकास : Government of India(भारत सरकार)	विभाग) (TESTING				U North	ital India To Empower rakhand SLNA(SLNA Role)
State Profile a	and Capacity Building <					wercome, ottai	akhanu oliva(oliva kole)
Physical Plan	a and Achievement <	Update/View Physical Annual Action Plan	View Head/Activity				
Complete/Rej	ject of Physical Plan	Update Activities of Phys	sical Action Plan to Com	plete Project			
	ject of Work created	Projects:	Financ	ial Year:			
	ject of Physical Achievement as of Physical Action Plan to Complete	PITHORAGARH-WDC - 10 /2023-24	~ 2023	3-24	← Get t	Details	
 Update Activ 	ivities of Physical Action Plan to		Final List of Act	tivity			
	iection of Quarterly Targot	Name of Head	Name of Activity		Plan Quantity/ Area to be developed	Action	
 PFMS Reports 		Area brought under Horticulture	Pomology/Fruticulture	ha	200.00	Edit	
- Hopor to		Area brought under Horticulture	Olericulture	ha	10.30	Edit	
		Area brought under Horticulture	Others	ha	11.10	Edit	
		Area covered under Soil and Moisture conservation activities	Others	ha	10.10	Edit	
4800 A	Watershed Development Component-Pradha	n Mantri Krist Undate Plan Quantity	Area to be ×			A- A A+	
State Profile 6	Waterahed Development Component-Pradha Department of Land Resources (भूमि संसाधन Ministry of Rural Development(सामीण विकास Government of India(भारत सरकार) and Capacity Bunding	विभाग) मंत्रासय) Name of Head Area brought under Horticultur	Area to be			D	tal India ^{75 Empered} akhand SLNA(SLNA Role)
	Department of Land Resources (भूमि संसाधन Ministry of Rural Development(ग्रामीण विकास Government of India(भारत सरकार)	दिभाग) मंत्रालय) Name of Head Area frought under Horticultur Name of Activity	Area to be			D	To Engower
 Physical Plan Complete/Rej 	Department of Land Resources (1) मि संसाधन Ministry of Rural Development(11111) विकास Government of India (1173 सरवार) and Capacety Building and Addieveness ever of Physical Flam	Ramm, натеч) Update Plan Quantity developed Name of Head Name of Activity Update Und	re v	iplete Project		D	To Engower
 Physical Plan Complete/Rej Complete/Rej 	Department of Land Resources (भूमि संसाधन Ministry of Rural Development(प्रामीण विकास Government of India(भारत सरवार) and Capacity Duilding and Adhievement set of Physical Plan per of Work oreated	Ranim) нятеч иона иона Update Plan Quantity developed Name of Head Алеа Frought under Horticultur Name of Activity Update Olericulture	re v	iplete Project		D	To Engower
 Physical Plan Complete/Rej Complete/Rej Complete/Rej 	Department of Land Resources (भूमि संसाधन Ministry of Rural Development(प्रामीण विकास Government of India(भारत सरकार) and Capacity Building * and Achievement evel of Physical Fan peet of Physical Achievement	Ranm) Hятеги Update Plan Quantity developed Name of Head Area brought under Horticultur Update Vina Vina Vina Vina Vina Vina Vina Vina		iplete Project		D	To Engower
 Physical Plan Complete/Rej Complete/Rej Complete/Rej Add Activitie 	Department of Land Resources (भूमि संसाधन Ministry of Rural Development(प्रामीण विकास Government of India(भारत सरवार) and Capacity Duilding and Adhievement set of Physical Plan per of Work oreated	Ranm) нятеги Update Plan Quantity developed Name of Head Area brought under Horticultur Name of Activity Ofericulture Under Plan a Control (Control (Contr			~ 001	D	To Engower
 Physical Plan Complete/Rej Complete/Rej Complete/Rej Add Activities Project 	Department of Land Resources (भूमि संसाधन Ministry of Rural Development(प्रामीण विकास Government of India(भारत सरकार) and Capacity Building * and Achievement evel of Physical Fan peet of Physical Achievement	Constanting Constanti		ial Year:	v) Cent	Welcome, Uttar	To Engower
Physical Plan Complete/Rej Complete/Rej Complete/Rej Complete/Rej Outplate/Rej Update Activitie Project Approval/Reje	Department of Land Resources (1) मि संसाधन Ministry of Rural Development(प्रामीण विकास Government of India (1) सरसरस्या) and Capacity Dubling and Adhievement gets of Physical Plan gets of Physical Achievement er of Physical Achievement er of Physical Achievement	Ranim, нятеч) Чоним Update Plan Guantity developed Name of Head Area Frought under Horticultur Name of Activity Olericulture Und Plan Project Plan Project Plan 20.4	re Classification De Classific	ial Year: 3-24 Uvity.	Plan	Detants	To Engower
Physical Plan Complete/Rej Complete/Rej Complete/Rej Complete/Rej Add Activitie Project Update Activ Project Approval/Rej PFMS	Department of Land Resources (1) में संसाधन Ministry of Rural Development(1) में कि कास Government of India (1) सरव सरकार) and Capacity Building and Addiversenses even of Physical Plan peet of Work created ject of Physical Action Plan to Complete rithen of Physical Action Plan to Complete	Constanting Constanti		ial Year: 3-24		Detants	To Engower
Physical Plan Complete/Rej Complete/Rej Complete/Rej Complete/Rej Add Activitie Project Update Activ Project Approval/Rej PFMS	Department of Land Resources (1) में संसाधन Ministry of Rural Development(1) में कि कास Government of India (1) सरव सरकार) and Capacity Building and Addiversenses even of Physical Plan peet of Work created ject of Physical Action Plan to Complete rithen of Physical Action Plan to Complete	Contact Plan Culuatity developed Name of Head Name of Head Name of Head	re of Activity	ial Year: 3-24 Uvity.	Plan Quantity/ Area to	Velconse, Ottar Petrale	To Engower
 Physical Plan Complete/Rej Complete/Rej Complete/Rej Add Activitie Project Update Activity Project 	Department of Land Resources (1) में संसाधन Ministry of Rural Development(प्रामीण विकास Government of India (1) सरवास्य सरकार) and Capacity Building and Addievement and Addievement set of Physical Action Plan to Complete rithen of Physical Action Plan to Complete	Ranim, нятеч) Чоним Update Plan Guantity developed Name of Head Area Frought under Horticultur Name of Activity Olericulture Und Plan Project Plan Project Plan 20.4	re Classification De Classific	ial Year: 3-24 IIVITY Unit	Plan Quantity/ Area to be developed	Detants	To Engower
Physical Plan Complete/Rej Complete/Rej Complete/Rej Complete/Rej Complete/Rej Complete/Rej Odd Activitie Project Update Activ Project Approval/Rej PFMS	Department of Land Resources (1) में संसाधन Ministry of Rural Development(प्रामीण विकास Government of India (1) सरवास्य सरकार) and Capacity Building and Addievement and Addievement set of Physical Action Plan to Complete rithen of Physical Action Plan to Complete	Rahim) Harriera Lipera Lipera Projects Pr	re Contraction of the second s	ial Year: 3-24 Unit Da	Plan Quantity/Area to be developed 200.00	Welcome Utear Details Action Ecs	tal Justic

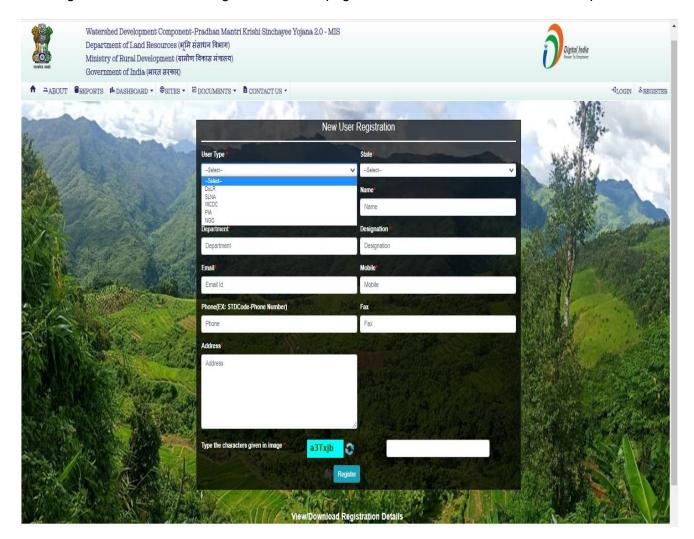
View the updated plans quantity/Area to be developed list below

					A- A A+	
Watershed Development Component-Pradhan Mants Department of Land Resources (भूमि संसाधन विभाग) Ministry of Bural Development(सामीण विकास मंत्रावय) Government of India (भारव सरकार)	ri Krishi Sinchayee Yojana 2.0 - MIS (TESTING SIT	臣)			Deg	i tal India To Empower
				'	Welcome, Uttar	akhand SLNA(SLNA Role) -
State Profile and Capacity Building	Update/View Physical Annual Action Plan	ead/Activity				í
Physical Plan and Achievement						
Complete/Reject of Physical Plan	Update Activities of Physical A	ction Plan to Complete	e Project			
Complete/Reject of Work created	Plan Updated Successfully					
Complete/Reject of Physical Achievement	Projects:	Financial Year				
Add Activities of Physical Action Plan to Complete Project	PITHORAGARH-WDC - 10 /2023-24	♥ 2023-24		← Get De	tails	
Update Activities of Physical Action Plan to Complete Project		Final List of Activity				
Approval/Rejection of Quarterly Target				Plan		
PPMS <	Name of Head	Name of Activity	Unit	Quantity/ Area to be developed	Action	
Reports <	Area brought under Horticulture	Pomology/Fruticulture	ha	200.00	Edit	
	Area brought under Horticulture	Olericulture	ha	20.40	Edit	
	Area brought under Horticulture	Others	ha	11.10	Edit	
	Area covered under Soil and Moisture				_	

6. SLNA Admin User- (User Module)

6.1 New User Registration (Live Site)

Select the user type "SLNA/WCDC/PIA" from the drop down and fill the form as instructed then select the state. After completing the form click on register button. Once the user gets registered, user can see their details using view/Download registration details link and can take a print out. Creating another user or moving back to home page is as same as DOLR user creation process.



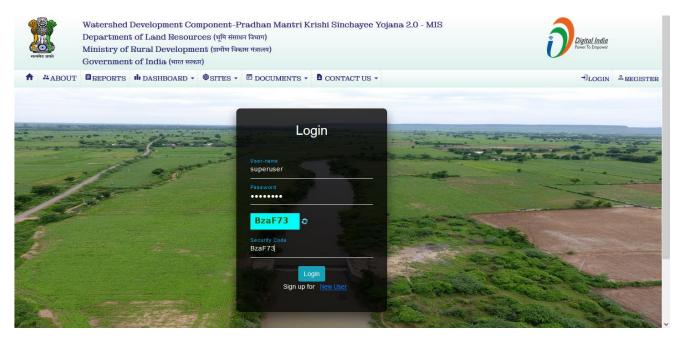
New User Registration id (View/Download PDF)

स्वयंग्व जयते	Watershed Development Component-Pradhan Mantri Krishi Sinchayee Yojana 2.0 - MIS Department of Land Resources (धूपि संसाधन विधाग) Ministry of Rural Development (ग्रामीण विकास मंत्रालय) Government of India (धारत सरकार)											
A ABOU	T BREPORTS	III DASHBOARD -	SITES -	DOCUMENTS -	CONTACT US -	-J _{LOGIN}	REGISTER					
View/Download PDF for new user Registration												
			Registration	ld 001073	View/Downlo	oad PDF						
Note: Note:												

•	$\uparrow \downarrow$ 1 of 1		- + 110)% 🗸			p 🖶	Ċ I	»
	Wa	tershed Development Corr		ural Developm	ient	ee Yojana (WDC-P		int	٨
		Desistantian Id Name		-	Makila	Address			
		Registration Id Name WDC-PMKSY-0001073 PIA IW		Designation Email bject Officer slna.manipur gmail.com	Mobile @ 9774112125	Address DC Imphal West			
		Report generated by WDC-PMKSY software	on 03/Sep/2022 10:43 AM			Source : WDC-PMKSY			

After clicking on Download button following page will appear from here user can take the print out. After taken the printout, send the form (PIA level user account) by putting your signature with rubber stamp in it through mail/E-mail to your SLNA MIS co-coordinator for activation. Only SLNA/WCDC user account will be provided by DoLR Admin and e-mail can be send to **support-wdcpmksy@nic.in**

Login Page



	Department of Land Res	ources(भूमि संसाधन विभाग) pment(ग्रामीण विकास मंत्रालय)	ntri Krishi Sinchayee Yojana 2.0 - MIS	Digital India Power To Empower
				Welcome, SYSTEM(System Role) -
🕂 Menu Manag	ement <		Welcome SYSTEM	
User Manage		User Name:	SYSTEM	
Master <		State:	Select- ANDHRA PRADESH ARUNACHAL PRADESH ASSAM BIHAR CHHATTISGARH	District:
		Email:		Phone:
		Mobile:		Fax:
		Address:		
		Update Profile		

After Login into the Super user has to follow the "" link in User Management menu to open the User Search screen. From here Super user can search the user by entering the given criteria. In **Search form, select New from Status and Appropriate User type**.

स्वमेव जयते	Watershed Development Department of Land Res Ministry of Rural Develo Government of India(भार	sources(भू pment(ग्राम	oment(प्रामीण विकास मंत्रात्तय)													
													Welcom	e, SYSTEN	l(System F	
Η Menu Manage	ement <								User S	earch	ו					^
🖶 User Manage	ement <	User Id								Name	;					
🖁 User Search																
🚦 User Role Ma	νp	Designatio	n							Depa	rtment					
Inactive Menu	u <	User Email								User	Туре		PIA		v	,
🖶 Master <													L			
🖶 Reports <		Status			New	1			~							
															Search	
🖶 User Management 🕻								User	Search Result							
User Search																
User Role Map		Registration Id	State Code	State	User Type	User Id	User Name	Designation	Department	NGO Id	Register with	Email		Phone		
🖬 Inactive Menu 🕻					-				2224.07						_	-
🖬 Master 🕻		WDC-PMKSY- 001073	14	MANIPUR	PIA		PIA IW	Project Officer	DRDA Wing			slna.manipur@	gmail.com	9774112125	Activate	Delete
📰 Reports 🕻		WDC-PMKSY- 001085	14	MANIPUR	PIA		PIA TML	Project Officer	DRDA Wing			sina.manipur@	gmail.com	9774112125	Activate	Delete
		WDC-PMKSY- 001104	8	RAJASTHAN	PIA		RAMESH CHANDRA VERMA	ASSISTANT ENGINEER	WATERSHED DEVELOPMENT AND SOIL CONSERVATION			-	ASTHAN GOV.IN	9460084658	Activate	Delete

Now from the search result click on Activate button to activate the respective user.


6.2 New User Registration (Testing Site)

Select the user type "SLNA/WCDC/PIA" from the drop down and fill the form as instructed then select the state. After completing the form click on register button. Once the user gets registered, user can see their details using view/Download registration details link and can take a print out.



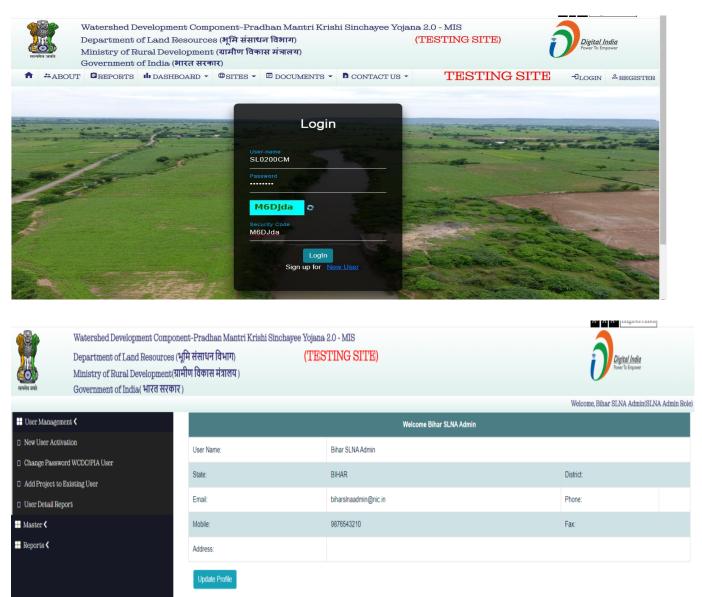
New User Registration id (View/Download PDF)

							4	A- A A+ English/Hindi			
9		Watershed D	evelopment Com	ponent-P	radhan Mantri Kri	shi Sinchayee Yo	jana 2.0 - MIS 💋 🖉	3			
	्रिक यमेव जयते	Ministry of F	of Land Resource ?ural Developmen of India (भारत सरकार)	15 (ग्रामीण विक			(TESTING SITE)				
A	ABOUT	BREPORTS	III DASHBOARD -	SITES	DOCUMENTS -	CONTACT US -	TESTING SITE	→LOGIN ^{&} REGISTER			
				Viev	w/Download PDF for	new user Registrat	tion				
				Registration	ld 00075	View/Down	nload PDF				
	» He » Al	ome pout Us		» Repor [*] » Whats ①	wdcpmksy.dolr.gov.in		» Login » Register				
	W		s site has been updated by re ntained by National Informati	tics Center: E			s, Ministry of Rural Development(MoRD), Government of India. O or above versions of these browsers with resolution 1024 X 768 Cancel				



After clicking on Download button following page will appear from here user can take the print out. After taken the printout, send the form (PIA level user account) by putting your signature with rubber stamp in it through mail/E-mail to your SLNA MIS co-coordinator for activation. Only SLNA/SLNA Admin user account will be provided by DoLR Admin and e-mail can be send to **support-wdcpmksy@nic.in**

Login Page



After Login into the SLNA Admin user has to follow the "" link in User Management menu to open the User Search screen. From here SLNA admin can search the user by entering the given criteria. In **Search form, select New from Status and Appropriate User type**.

										A-	A A+ Englis	h/Hindi
Watershed Development Comp Department of Land Resources Ministry of Rural Development Government of India(भारत सरव	(भूमि संसाधन विभ (बामीण विकास मंत्र	ाग)		Digital India Prew To Empower								
										Welcome, N	aveen Agrawal()	SLNA Admin Role)
User Management < New User Activation	User Id						Name					
Change Password WCDC/PIA User	Designation					Depar	iment					
Add Project to Existing User	User Email							User Type PIA			~	
User Detail Report	0											
Master <	Status		New				*					
📰 Reports <												Search
						User Search Re	sult					
	Registration Id	State Code	State	User Type	User Id	User Name	Designatio	n Department	Email	Phone		
	13	10	BIHAR	PIA		Naveen Agrawal	STD	NIC-DoLR	naveen@nic.in	9868179189	Activate	Delete

Now from the search result click on Activate button to activate the respective user.

6.3 Project Assigned

Depart Ministr	d Development Component-Pradhan Mai nt of Land Resources (भूमि संसाधन विभाग) f Rural Development(यामीण विकास मंत्रालय nt of India(भारत सरकार)	Power To Empower
		Welcome, SYSTEM(System Role) *
Η Menu Management <		User Role Map
🕂 User Management 🗸	PIA's account is activated successfully.	IIIy. His/Her user id: P110184SO and password: UFXge8j_WT
User Search	Application WDC-PMK	PMKSY
User Role Map	UserType * Select	elect Type 🗸
Inactive Menu 🔇	Users * Select	elect Users 🗸
🖶 Master <		
Reports 🗸	Roles * Select	ect Roles V
	* Indicates Mandatory	
	Save	Update Cancel

As user is activated system generates the User-Id and password for the user so that the user can login to the system.

	Watershed Development Compon Department of Land Resources (Ministry of Rural Development(Government of India(भारत सरकार	भूमि संसाधन विभाग) ामीण विकास मंत्रालय)	Sinchayee Yojana 2.0 - MIS (TESTING SITE)			Velocome. Bihar SLNA Admin(SLNA Admin Bole) *
User Management	× (User Project Map	weicome, Binar SLNA Admin(SLNA Admin Role) +
New User Activation		Application	WDC-PMKSY			
Change Password	WCDC/PIA User	State	BIHAR			
Add Project to Exit	isting User	District *	BANKA	~		
User Detail Report	5					
📰 Master <		Users *	PI10190BS	~		
🖶 Reports <		Project *	Select Project BANKA-WDC - 872021-22	* B	ANKA WOC - 8 (2021-22)	
		Roles	6-PIA Role	~		
		 Indicates Mandatory 				
			Save			

As user is activated, system immediately demands to assign the role for the respective user.

To assign the role select the application, District, Users, Project, Roles respectively from the drop down boxes and click on save button to assign the selected Projects and Role to the user, If the PIA user is not assigned the project then he/she will not be able to login to the system

6.4 Change Password of WCDC/PIA

To change the password, user has to type the user ID and click on the search button. After that user will get the details. To change the password user has to click on the "Change Password" button. After that input the Old password, new desired password and confirm the same. Then click on change password button.

Watershed Development Component-Pradhan Mantri Krishi Sinchayee Yojana 2.0 - MIS Department of Land Resources (भूमि संसाधन विभाग) (TESTING SITE) Digital India Ministry of Rural Development(तामीण विकास पंचालय) Government of India(भारत सरकार) Welcome, Chhattisgarh SLNA Admin(SLNA Admin Role)											
User Mana			Char	ge Password of WCDC/PIA							
📓 Change Pa	ssword WCDC/PIA User	User ID	PI22387UP	PI22387UP Search							
📓 Add Projec	ct to Existing User										
📱 User Detai	il Report										
Master Change Password of PIA Users											
🔛 Reports <		User Type	PIA								
		User Id	PI22387UP		Change Password						
		State	CHHATTISGARH								
		District	RAIPUR								
		Project	RAIPUR-WDC - 9 /2022-2	23 ,							
स्वमेव जयते	Watershed Developm Department of Land Ministry of Rural De Government of India	- Resources (धूमि संसाधन velopment(य्रामीण विकास	विभाग)	Sinchayee Yojana 2.0 - MIS (TESTING SIT		Digital India Power To Empower					
				Welco	me, Chhattisgarh SLM	NA Admin(SLNA Admin Role) 🔻					
🔛 User Mana	agement <		🔒 Change passw	ord							
🛛 New User A	Activation										
🛿 Change Pa	ssword WCDC/PIA User		User-id :	PI22387UP							
🚦 Add Projec	et to Existing User		Old :	•••••							
🖁 User Detai	il Report		New :	•••••							
🔛 Master <			Conform :	Conform :							
🔢 Reports 🗸											
			Password must conta character and should		ter and special Password Cancel						

6.5 Add Project to Existing Users

Click on Add Project for Existing Users and then you choose District, User Id and select Projects. After that click on save button.

ereire arei	Watershed Development Compo Department of Land Resources(Ministry of Rural Development(व Government of India(भारत सरका	भूमि संसाधन विभाग) प्रामीण विकास मंत्रालय)	Sinchayee Yojana (WDC-PMKSY)		As A English Hindi Digital India Provide Impose
					Welcome, Naveen Agrawal(SLNA Admin Role) -
🔠 User Managemen	ι<				User Project Map
New User Activation	on	Application	WDC-PMKSY		
Change Password	WCDC/PIA User	State	BIHAR		
Add Project to E	kisting User	District *	BANKA	~	
User Detail Report	t				Already Assign project. BANKA-PMKSY-2/2021-22, BANKA-PMKSY-1/2021-22, BANKA-PMKSY-
🔣 Master <		Users *	PI10190AI	~	
📰 Reports <					3/2021-22, BANKA-PMKSY-4/2021-22
		Project *	Select Project BANKA-PMKSY-5/2021-22	▲ ↓	(BANKA-PMK0Y-3021-32)
		Roles	6-PIA Role	~	
		* Indicates Mandatory			
			Save		

6.6 User Profile Updation

To update the user profile, click on Welcome User - (Profile). And update your profile.

	Department of Land Resource	- es (भूमि संसाधन विभाग)	Krishi Sinchayee Yojana 2.0 - MIS (TESTING SITE)		Digital India
ચ્ચ્ચ્ચ્ચ સત્વમેવ जવતે	Ministry of Rural Developmen Government of India(भारत सर				Welcome, Naveen Agrawal(PIA Role) -
🕂 Add Initial Pro	ject Details 🗲	Request For Level User Account	unt Ed	it Profile	weicome, Naveen Agrawai(PIA Role)
 Base Line Surv Physical Plan a 	rey < and Achievement <	User Id:	P10220RL		
	ng Project implementation <	Registration Id:	PMKSY-000573		
🕂 Reports <		State Name:	HIMACHAL PRADESH		
		District Name: Project Name:	KULLU -Selet KULLU-WDC - 4 /2021-22 KULLU-WDC - 5 /2021-22		
🗮 Add initiai Pro	ikot ijetalis <	User's contact information	· · · · · · · · · · · · · · · · · · ·		
Base Line Surv	леу <	Name * Naveen Agrav	val		
	and Achievement <	Designation * STD			
📰 Reports <		Email ID * Support-wdcpi	mksy@nic.in		
		Phone No.			
		Mobile No. * 9868179189			
		Fax No.:			
		Address * CGO			
		Update Profile Change	Password		

6.7 Uploading of Documents

Click on Upload of Document menu and then upload your uploading file (showing format) accordingly. Choose Publish option to display on home page. Click on submit button.

्रि () सप्पेव जले	Watershed Development Componen Department of Land Resources(भू Ministry of Rural Development(ग्राम Government of India(भारत सरकार)	मे संसाधन विभाग	T)	e Yojana (WDC-P	MKSY)			ĺ	Digital India Fower To Empower	
									ne, Bihar SLNA Adm	in(SLNA Admin Role) 🔻
🕂 User Management	٢.			Uplo	ading of Best Practice	es/Innovations/Case Studi	es for Knowledge	Sharing		
Master 〈 Activate Villages Uploading of Docu District Approval	iments	Subject								
Modify District/Bl		Aslasta Els fa	alast Obuu 51 No							
Augustas Content	Scheme for FPO and SHG	Select a file to t	ipload: Choose File No f	lie chosen	("Note:File type Only .o	oc, docx, ppt, pptx, jpg, jpeg, pd	r., xis, .xisx supported)			
	Scheme für PPO aug Srig	Category*	Document 🗸		Publish 🗍	New Caption 🗍				
🕂 Reports 🕻						Submit				
						List of Uploaded Data				
		Sr.No.	Category	Subject	File Name	New Caption	Publish	File Delete	Delete	Update

6.8 District approval Required

SLNA will decide weather district approval is required while submitting the annual action plan/work id/achievement. This has to be decided in term of YES or NO before feeding the data by PIA.

Department of Land Re	A- A A- English/Hindi esources(भूमि संसाधन विभाग) lopment(यामीण विकास मंत्रालय) तरत सरकार)
	Welcome, Naveen Agrawal(SLNA Admin Role) *
 ■ User Management ■ Master 	District approval Required ?
Activate Villages	
District Approval Required	
Modify District/Block/Master/Villages	1. Data entered by PIAs has to be verified/approved by District and SLNA.
🖬 Reports 🗸	2. Approval by District (WCDC) is not mandatory. State has to decide by filling "DISTRICT APPROVAL FORM".
	3. Approval by SLNA is mandatory. After approval of data by SLNA, data would be locked and no request would be entertain for unfreeze of data.
	4. Please confirm whether you want District to verify/approve the data filled by PIAs. It is being instructed to MIS Coordinator to fill up the form only after approval from your CEO. Kindly send the copy of approval of CEO to support-wdcpmksy@nic.in.
	5. Please Note that in case of verify/approval from District is not selected, all verify/approvals of data of PIAs will be done at SLNA level only.
	Your present selection for District Approval is : [<u>NO</u>]
	YES NO

6.9 Activate Villages

- Select the State LGD Directory Level, District and Block name from the dropdown menu and click on submit button
- After that you will see inactive villages list
- Villages you want to activate, Tick those villages and click on Activate selected villages button

	Watershed Development Comp Department of Land Resource Ministry of Rural Developmen	s (भूमि संसाधन वि	ाभाग)	ri Krishi S		ojana 2.0 STING						í	Digital India Power To Empower		
ख्या सत्यमेव जयते	Government of India(भारत सरकार)		ગાલય /									U			
												Welcome, Bih	ar SLNA Admin	(SLNA Admin Role)	-
User Management	t <	List of M				rampancha									
Activate Villages	8	State:	BIHAR Misr	natch LGD Di	rectory Level:	Village Level		strict Name:	ARARI	4 v	Block Name: ARAF	RIA V			
District Approval	Required		_			Block Level			Submit						
Reports <		Show 10	✓ entries			Gram Panch Village Leve									
		SI. No.	∎ Select All	State Name	State LGD Code	District Name	District LGD Cod e	Block Name	Block LGD Code	Gram Panchayat Name	Gram Panchayat LGD Code	Villages Name	Villages LGD Cod e	Action	
		1	2	3	4		6		8	9	10	11	12		
		1	•	BIHAR	10	ARARIA	188	ARARIA	1624	MADANPUR EAST	93658	Madanpur	221802	Inactive	
		2		BIHAR	10	ARARIA	188	ARARIA	1624	MADANPUR WEST	93659	Madanpur	221802	Inactive	
		3		BIHAR	10	ARARIA	188	ARARIA	1624	RAMPUR MOHANPUR EAST	93663	Rampur Mohanpur	221839	Inactive	
		4		BIHAR	10	ARARIA	188	ARARIA	1624	RAMPUR MOHANPUR WEST	93664	Rampur Mohanpur	221839	Inactive	
		Showing 1 to	4 of 4 entries										Previou	s 1 Next	Ĩ
		Activate	Selected Villag	es											~

6.10 Details of Active/Inactive Users

- Chose the user type •
- Select the State, select the status and then click the view report •
- You will see details of all your users along with their user-ids

											A- A	A+
8	Watershed Development Compone	ent-Pra	dhan Mantri Kr	ishi Sincha	yee Yojana 2.0	- MIS						
	Department of Land Resources (*	मि संसा	धन विभाग)		(TESTI	NG SITE)				า	Digital India
्रि सन्यमेव जयते	Ministry of Rural Development(मीण विव	गस मंत्रालय)								U	Power To Empower
सत्यमेव जयते	Government of India(भारत सरकार)										
								Letalis of Active Users		Welcome,	Uttarakhan	nd SLNA Admin(SLNA Admir
User Managemer	nt 🤇											
New User Activat	tion	User	Type* SLNA, WC	DC and STATE	✓ State*	JTTARAKHAND	✓ Status*	Select- View Report				
Change Password		S.Ne	District Name	User-ID	User Name	Department	Designation	Active Address	Phone Number	Mobile Number	Fax Number	E-mail
User Detail Repo Master	rt K	1		SL0500DR	Uttarakhand SLNA	SLNA	SLNA CEO	Uttarakhand		99999999999		abc@nic.in
Reports	κ.	2		SL0500DS	Uttarakhand SLNA Admin	SLNA	SLNA CEO	Uttarakhand		99999999999		abc@nic.in
		3	ALMORA	DI0545TE	Dr S K UPADHYAY	PMKSYWDC	DPD	DPD DPD OFFICE(WCDC) DISTRICT ALMORA		9412087916		dpdpmksyalmora@gmail.co
		4	Pauri Garhwal	DI0552TF	DR S S SHRIVASTAV	PMKSYWDC	DPD	DPD OFFICE BUAKHAAL-PMKSYWDC-2.0 PAURI GARHWAL		8126209249		dpdpauri@gmail.com
		5	PITHORAGARH	DI0553TG	MR A K TAMTA	PMKSYWDC	DPD	DPD OFFICE PMKSYWDC-2.0 WATERSHED MANAGEMENT NEAR THANA KOTWALI PITHORAGARH		9319925125		dpdpmksypith@gmail.com
		6	ALMORA	DI0545ACG	Omlata	NIC-DoLR	Sci-C	CGO Complex.		9810035102		support-wdcpmksy@nic.in
		7	PITHORAGARH	DI0553AFM	Omlata	NIC-DoLR	Sci-C	CGO Complex. New Delhi		9810035102		support-wdcpmksy@nic.in

Data presented in this site has been updated by respective State Governments UT Administration and Department of Land Resources Ministry of Baral Development/MoRD, Government of India. Website hosted and maintained by National Informatics Center, Bost viewed on Google Chrone Viersion 50 or above and Mozilla Piedro 50 or above versions of these between with resolution 1024 X 788 Copyright 2019 © Department of Land Resources All Rights Reserved.

6.11 Add/View Details of Physical Plan Other Activities Sub-Category

- Select the sub-menu "Add/View Details of Physical Plan Other Activities Sub-Category"
- Click on Add other sub-category button and fill the sub-category details
- User can also edit/delete wrongly added "other sub-category" by clicking on edit/delete button
- After adding other sub-category, login with the PIA user, create work-ids for other activities of this head, get them approve and map the generated work-ids to the other sub-category added
- Fill the status of work-ids after work-ids is approved
- And then fill your physical achievements for these work-ids

aya ang G										LNA Admin
User Management Master	< <	Details of	Physical Other Sul	b Category					Add Ob	er Sub Category
Activate Villages District Approval Req	-2111/24/27	Other Sub- Category	Head Code(head d	escription)		Other Sub Category	SeqNO	Status	Edit	Delete
Add/View Details of I abegory	Physical Other Activities Sub	Code								
eports	<	26	Area brought under	Horticulture		Nala Plug	6.00	A	1	•
		28	Area covered under	Soil and Moisture conservation activities		Injection Well	6.00	A		
		27	Water Harvesting St	tructure (New created)		New Pond	9.00	A	1	
	Vaterathed Development Component			Add Physical-Sub Activity	×					
	Vatorshed Development Componen lepartment of Land Resources (VIR Inisisty of Rural Development(VIRI) Novemment of Lindia (NTR 47677)	र संसाधन विभ	(IF)	Head Code and Desc				ð.	Nigital India	
	epartment of Land Resources (भूगि finistry of Rural Development(ग्रामी	व संसाधन विभ ण विकास मंत्रा	मा) लम्)		×		Welcome	2	Ngital India Internationalis	
D Marine Markagements Manber	epartment of Land Resources (भूगि finistry of Rural Development(ग्रामी	र संसाधन विभ ण विकास मंत्रा Details of	(IF)	Head Code and Desc 2.Area brought under Horticulture Activity Code and Description Others			Welcome	ð.	Ngital India Internationalis	
antor ctivate Villages	epartment of Land Resources (भूमि finistry of Raral Development(प्रामी iovernment of India(भारस सरकार) < < <	व संसाधन विभ ण विकास मंत्रा Details of Other Sub-	म) लय) Physical Other.Su	Head Code and Desc 2.Area brought under Horticulture Activity Code and Description Others Other Sub Category	~	Piter Ini Colonov		Disarskhand t	Ngital India BLNA Admin(5 O Ant Om	er Dub Calegye
Bar Management Instor ctivate Villages Intrict Approval Req	epartment of Land Resources (भूमि finistry of Raral Development(प्रामी iovernment of India(भारस सरकार) < < <	र संसाधन विभ ण विकास मंत्रा Details of	मा) लम्)	Head Code and Desc 2 Area brought under Hortsuture Activity Code and Description Others Other Stub Codegory Nata Plug	~	Other Bub Category	Welcom	ð.	Ngital India Internationalis	
er Management lastor crivate Villages istrict Approval Beq dd/View Details of P gory	epartment of Land Resources (भूमि finistry of Rural Development(प्राम) lovernment of India(भारत सरकार) < <	व संसाधन विभ ण विकास मंत्रा Details of Ottier Sub- Category	म) लय) Physical Other.Su	Head Code and Desc 2.Area brought under Horticulture Activity Code and Description Others Other Sub Category	~	Other Sub Category Noto Plug		Disarskhand t	Ngital India BLNA Admin(5 O Ant Om	er Dub Citinge
are Management fastor critvate Villages Intriot Approval Beg dd/View Details of P gory	epartment of Land Resources (भूमि finistry of Rural Development(प्राम) lovernment of India(भारत सरकार) < <	व संसाधन विभ ण विकास मंत्रा Details of Other Sub- Category Code	IT) CT4) Physical Other Su Head Code(head d	Head Code and Desc 2 Area brought under Horticulture Activity Code and Description Others Other Sub Category Hala Plug Sequence No	~		SeqNO	Distantia	Statistics SEARA Administr Addition Edit	er Sub Calinge Delete
are Management fastor critvate Villages Intriot Approval Beg dd/View Details of P gory	epartment of Land Resources (भूमि finistry of Rural Development(प्राम) lovernment of India(भारत सरकार) < <	त संसाधन विभ ण विकास मंत्रा Details of Other Sub- Category Category 26	III) Physical Other Su Head Code(head d Area brought under	Head Code and Desc 2 Area brought under Hartisulture Activity Code and Description Others Other Sub Category Hotel Plug Sequence No 6	~	Nala Plug	SeqNO 6.00	De Status	Statistics SEARA Administr Addition Edit	er Sub Calinge Delete
Here Management Anator Colivate Villages Herefot Approval Bee	epartment of Land Resources (भूमि finistry of Rural Development(प्राम) lovernment of India(भारत सरकार) < <	व संसाधन विभ ण विकास मंत्रा Details of Guier Sub- Code 26 28	TT) Physical Other Su Head Code(head a Area brought under Area covered under	Head Code and Desc 2 Area brought under Hortsuture Activity Code and Description Others Other Stub Cottegory Nata Plug Sequence No 6 Status	×	Nele Plug Injection Well	5eqNO 6.00 6.00	Status A	Statistics SEARA Administr Addition Edit	Delete

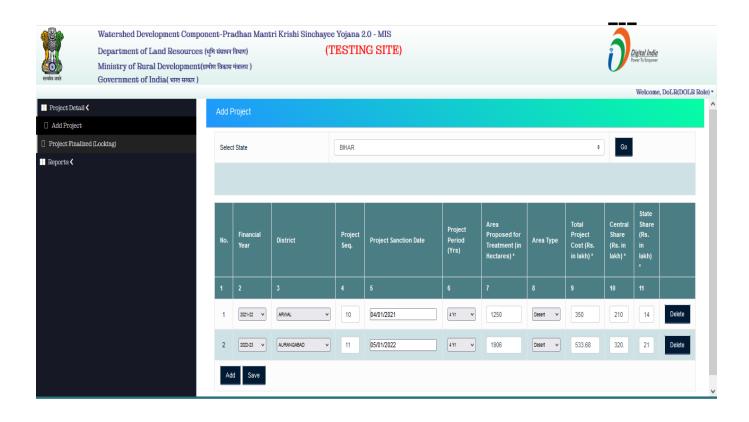
View the added other sub-category activities can be seen below



7. Project Module

7.1 Add Projects

- Select State and click "Go" button
- Select year, district, project no. And fill remaining details then click on save button.
- Add button" will add a new row of another project.
- Delete button can be used for deleting the row



7.2 List of Projects to Finalized

- Select the state and district from dropdown
- Select the financial year and click on status as New and click on Go button
- After that select the project from the detail shown below
- Click on complete button

्रिक्ट जरते सत्यमेव जरते	Watershed Development Compor Department of Land Resources(३ Ministry of Rural Development(य Government of India(आरत सरकार	गूमि संसाधन विभा ामीण विकास मंत्रा	radhan Mantri Krishi Sinchayee Yojana (WDC-PMKSY) तधन विभाग)										English/Hindi <i>tal India</i> a ⁻ To Empower Icome, Naveen(DC	OLR Role)	
🕂 Project Detail	<	List of Proje	of Projects to finalized												
Add Project		Noto: All amo	Note: All amounts(in Lakhs ₹), All Area in Ha.												
Project Finali	zed (Locking)	Note. All allio	unis(in La	KIIS K), AII A	iea ili na.										
📰 Reports <	🖶 Reports 🕻		Select State BIHAR			BAD									
			Select Financial Year			1-22 🗸		St	Status		New O On going				
		Go													
		■ Select All	S.No.	State Name	Financial Year	Project Name	Project Start Date	Area Sanctioned	Total Cost	Central Share	State Share	Current Phase	Project Phase	Action	
		1	2	3	4		6	7	8	9	10	11	12	12	
		۵	1	BIHAR	2021-22	AURANGABAD- PMKSY-1/2021- 22	01/04/2021	4.00	0.48000	2.00000	3.00000			Delete	
								Complete							

7.3 Year wise List of Sanctioned Projects Report

- Select the state and district from dropdown
- Select the financial year and click on the Go button and then see the list of ongoing projects

सत्यमेव जसते	Department Ministry of	ershed Development Component-Pradhan Mantri Krishi Sinchayee Yojana 2.0 - MIS artment of Land Resources (भूमि संसाधन विभाग) (TESTING SITE) istry of Rural Development (प्रामीण विकास मंत्रालय) ernment of India (भारत सरकार) EPORTS IL DASHBOARD - @SITES - E DOCUMENTS - CONTACT US - TESTING SITE							Digital Indi Power To Empow	<u>1</u> r
♠ ² AB	SOUT BREPORTS	III DASHBOARD -	⊕sites •	DOCUMENTS -	CONT.	ACT US 🔻	ESTING S	ITE	-) LOGI	N ^A REGISTER
Format P	1 - Year wise List of	Sanctioned Projec	ts							
Select State	All State	✓ Selec Distric	AII [District Finance	ial Year	All Financial Year v	Go			
Display 10	Records Excel	PDF						Α	JI amounts(in Rs lakhs), All Area in Ha.
Display 10 S.No.	✓ Records Excel State Name	PDF Financial Year	Project I	Name	ŧ	Project Start Date	Area Sanctioned	A ♦ Total Cost ♦	ul amounts(in Rs lakhs Central Share \$), All Area in Ha. State Share \$
			 Project I 4 	Name	ŧ	Project Start Date #	Area Sanctioned			State 🛔
	State Name	+ Financial Year	4	Name arama Raju-WDC - 1 /2	\$			+ Total Cost +	Central Share \$	State Share
S.No. ▲	State Name	+ Financial Year 3	4 Alluri Sitha		021-22	5	6	 ♦ Total Cost ♦ 7 	Central Share \$	State Share
S.No. ▲	State Name 2 ANDHRA PRADESH	 Financial Year 3 2021-22 	4 Alluri Sitha Anakapalli	arama Raju-WDC - 1 /2	021-22	5 20/01/2022	6 5000	 Total Cost \$ 7 1100.00 	Central Share \$ 8 660.00	State Share ∲ 9 440.00

7.4 Add Project Location

- Click on Add Project Location button
- Select projects from dropdown menu
- Select blocks and then select villages and click on Go button
- After getting the detail of villages user can save it as draft and check it
- User can also delete wrongly added villages by clicking on delete button
- After checking the data click on complete button

					A- A A+ English Ilindi			
Department of Land I	ent Component-Pradhan Ma Resources(भूमि संसाधन विभाग velopment(यामीण विकास मंत्राल (भारत सरकार))	ana (WDC-PMKSY)		Description			
Add Initial Project Details <			In a second second second		Welcome, Naveen Agrawal(PIA Role			
Add Project Location Details	Add Project Location	Add Watershed Committee	Mapping of Visage and	d Watershed Committee				
Project Preparedness	Add Project L	ocation(Village co	vered in the pr	oject area)				
🖬 Reports 🤇	Projects:		80	cks: (Kindly select the blocks which are	beign covered in the project			
	BANKA-PMKSY-4/20	21-22	J are	(6)				
	Block(s):			Select Blocks-	î			
	AMARPUR		B	RANKA				
	with mouse click) -Select Village Subhanpur Sindaria Khurd Kuthariahan Aminpur Arazi	Select Village Subhanpur Gangapur Bhataria Khurd Kuthariahat Aminpur Arazi		BELHAR CHANDAN DHURAIMA FULIDUMAR KATORIA Note: To select more than one block. Use control key in con mouse click v				
	Show 10 v entries	List	of villages covered	Contraction of the second second second				
				Sear				
	Block	GramPanchayat		¢ Village	• •			
				E-SUMOOT -				
	AMARPUR	SOBHANPUR		Subhanpur	delete			

7.5 Add Watershed Committee

- Click on Add watershed committee button
- Select project from dropdown menu
- Then enter watershed committee and click on save button
- User will get the list of saved watershed committee
- User can also delete wrongly added watershed committee by clicking on delete button

Department of Land Re	nt Component-Pradhan Mantri Krishi Sinchayee Yojana (WDC-PMK sources(मूनि संस्थान विमाग) opment(प्रामीण विकास मंजस्थ) तरहा सरकार)	0 encier
Add Initial Project Details 4	Add Project Location Add Materiated Converting Mapping of Ville	Weicome, Naveral Agravesk/FA Bale) *
C Add Project Location Details		
Insiect Preparedness	Watershell Commit	ther Created successfully
Reports C	Add Wew Watershed Committee added	tenshed Committee
	Select All	Watershed Name
		BANKA1
		BANKA2
	Dese	

7.6 Mapping of Village and Watershed Committee

- Click on Mapping of Village and watershed committee button
- Select Project Name from dropdown menu
- Assign watershed committee to the block/villages from the entries shown and click on save as draft button
- Finally after checking all the details click on complete button

				A- A A+ English
Watershed Development Comp Department of Land Resources Ministry of Rural Development Government of India(मारत सरव	(बामीण विकास मंत्रलय)	iana (WDC-PMESY)		0 Person
	Add Project Location Ad	of Watershed Committee Macoing of Vi	lage and Watershed Committee	Welcome, Navee
Add Initial Project Details	Als Project Location - Al	to nee sied connice	lage and maters not commutee	
D Add Project Location Details	Mapping of Villa	ge and Watershed Comm	nittee	
Project Preparedness	11 5			
E Reports C	Project Name	BANKA-PMKSY-4/2021-22	*	
	Show 10 v entres		Search	t
	Block	• Vilages	t Watershed Committee	• •
	AMARPUR	Subhanpur	BANKA2 ¥	
	AMARPUR	Gangapur	BANKA2 ¥	
	Showing 0 to 0 of 0 entries	2000 - 100 -		Previous Next
	Save as Draft			
	Show 10 v entries		Searc	h
	Block	Villages	t Watershed Committee	
	AMARPUR	Gangapur	BANKA2	
	Showing 0 to 0 of 0 entries			Previous Next
	Complete			

7.7 Add Project Location to Complete Projects

- Click on Add Project Location button
- Select projects from dropdown menu
- Select blocks and then select villages and click on Go button
- After getting the detail of villages user can save it as draft and check it
- User can also delete wrongly added villages by clicking on delete button
- After checking the data click on complete button

Department of Land Res	ources (भूमि संसाधन विभाग) pment(ग्रामीण विकास मंत्रालय	,	a 2.0 - MIS STING SITE)	ð	Digital India Power To Empower
				Welcome, Naveer	n Agrawal(PIA Role) 👻
Add Initial Project Details <	Add Project Location Add V	Vatershed Committee Mapping o	of Village and Watershe	d Committee	Î.
Add Project Location Details					
Project Preparedness	Add Project Locat	ion(Village covered ir	n the project a	area)	
Add Loaction to Complete Project	Projects:		Blocks: (Kindly select	the blocks which are beign cov	ered in the
🔜 Base Line Survey <	DATIA-WDC - 1 /2021-22	~	project area)		
📑 Physical Plan and Achievement <	Block(s):		Select Blocks SEONDHA		^
Progress during Project implementation	BHANDER	~	DATIA BHANDER		
PFMS <					
 Reports Add Initial Project Details Add Project Location Details Project Preparedness Add Loaction to Complete Project Base Line Survey Physical Plan and Achievement 	Villages: (To select more than or combination with mouse click) Name (Gram panchayat) Select Village Bisal Pura (BSALPURA) Kyolari (BARCHOLI) Tantana (TETANA) Tantana (TETANA) Rajpura (SEORA) Hardai (TETANA) Dati Dura (RADANA) After selecting the village(s) presi	Display Villages in form of Village	Note: To select more with mouse click	than one block, Use control key	in combination
\blacksquare Progress during Project implementation \triangleleft		List of villages cov	ered in the project	area	
🕂 PFMS <	Show All 🗸 entries		,,	Search:	
📰 Reports 🕻	Block	GramPanchayat	\$	Village	* *
	BHANDER	BISALPURA		Bisal Pura	delete
	BHANDER	BARCHOLI		Kyolari	delete
	Showing 1 to 2 of 2 entries			Previous	1 Next -

7.8 Mapping of new villages with Watershed Committee

- Click on Mapping of Village and watershed committee button
- Select Project Name from dropdown menu
- Assign watershed committee to the block/villages from the entries shown and click on save as draft button
- Finally after checking all the details click on complete button

Watershed Development Com Department of Land Resource Ministry of Rural Developmen Government of India(भारत सर	ut(ग्रामीण विकास मंत्रालय)	inchayee Yojana 2.0 - MIS (TESTING S)	W	U	<u>Digital India</u> Power To Empower en Agrawal(PIA Role) ♥
🕂 Add Initial Project Details 🕻	Add Project Location Add Watershed	Committee Mapping of Village	and Wa	tershed C	ommittee		
 Add Project Location Details Project Preparedness 	Mapping of Village and	Watershed Committ	ee				
Add Loaction to Complete Project	Project Name:	DATIA-WDC - 1 /2021-22					~
 Base Line Survey Physical Plan and Achievement 	Show All v entries				Search:		
🖶 Progress during Project implementation 🗸	Block	 Villages 		¢	Watershed Committee		¢
🕂 PFMS <	BHANDER	Bisal Pura			wc1 🗸		
📕 Reports 🗸	BHANDER	Kyolari			Wc2 V		
	Showing 0 to 0 of 0 entries Previous 1 Next						
EPFMS 🕻	Show All v entries				Search:		
🕂 Reports 🕻							
	Block	Villages	ŧ	Waters	hed Committee	ŧ	ŧ
	BHANDER	Bisal Pura		wc1			
	BHANDER	Kyolari		wc2			
	Showing 1 to 2 of 2 entries					Previous	1 Next
	Complete						v

7.9 Status of Project Preparedness

- Select the project from the dropdown
- click on project preparedness status
- click on save button

			A- A A+ English/Hindi				
Department of Land Reso Ministry of Rural Develop	ershed Development Component-Pradhan Mantri Krishi Sinchayee Yojana (WDC-PMKSY) artment of Land Resources(भूमि संसाधन विभाग) istry of Rural Development(यामीण विकास मंत्रालय) ernment of India(भारत सरकार)						
	_		Welcome, Naveen Agrawal(PIA Role) +				
🕂 Add Initial Project Details 🕻		5	atus of Project Preparedness				
Add Project Location Details							
Project Preparedness	Project *	BANKA-PMKSY-4/2021-22					
Reports 🗸	S.No.	Project Preparedness	Status				
	1	Whether DPR completed	⊙ Yes ● No				
	2	Watershed committed formed	○ Fully ○ Partly				
	3	Whether entry point activities	● Yes ● No				
	4	Entry point activities started	O Completed O Partly completed				
	5	Whether self help group formed	○ Yes ○ No				
	Save						

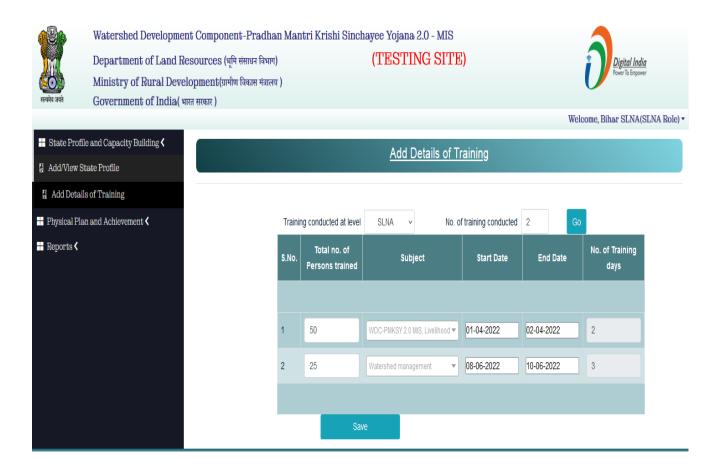
7.10 Add/View State Profile (SLNA User)

Here State Share has been released by State Govt. so you have to do data entry using this page selecting financial year, so that you can see all the data of that perticular financial year and also you can fill the due amount with accrued ineterest for releasing State share.

स्यमेव जयते	Department of Land I	- Resources (भूमि संसाधन विभा elopment(ग्रामीण विकास मंत्राल	· · · · · · · · · · · · · · · · · · ·	jana 2.0 - MIS STING SITE)	Digital India Power To Empower				
					Welcome, Bihar SLNA(SLNA Role) 🔻				
State Prof	ate Profile and Capacity Building Add / View State Profile								
Add/View	v State Profile	Total no. of Districts*							
🖁 Add Detail	ls of Training	38							
Ū.		Total no. of Blocks*		Total no. Of Micro-watershe	ds*				
Physical Pl	an and Achievement <	105		150					
Reports 🔇		Total geographical area (Lak	h ha.)*	Total untreatable area (Lakh	ı ha.)*				
		10.50000		20.10000					
		Area covered under pre-WD	C-PMKSY projects (Lakh ha.)*	Area covered under other watershed programmes (Lakh ha.)*					
		15.10000		18.33000					
		Total area with assured irrig	ation (Lakh ha.)*						
		13.55000							
		Draft							
		Complete							
		* Indicates mandatory							

7.11 Add Details of Training (SLNA User)

- Select Training Conducted at Level from the dropdown menu
- Enter no. of Training Conducted
- Fill description data and click on save button



8. Baseline Survey (Module)

8.1 Add Baseline Survey Plot wise

- Select project from the dropdown menu
- Select village from the dropdown menu
- Enter Plot no. / Survey no. / Gata no.
- Enter Treatable area of project (in ha) (Must be less then project sanction area)
- Chose Irrigation Status from the dropdown menu

						<u> </u>
्रि स्रियमेव जयते	Watershed Development Componen Department of Land Resources (भूर् Ministry of Rural Development(ग्राम Government of India(भारत सरकार)	Digital In Power To Eng	<u>ndia</u> oower			
		Add Baseline Survey Plot wi			Welcome, PIA 1	Banka(PIA Role) 🔻
🕂 Add Initial Pr	oject Details 🗸					
🕂 Base Line Su	rvey 🗸	Projects:		Village:		
Add Plot wise	details	BANKA-WDC - 4 /2021-22	~	Bhat Korama		•
Finalization of Finalizatio	f Plot wise details	Plot No./ Survey No. / Gata No.:		Plot Area (in ha.):		
Add details of	f Existing SHGs	1		25		
Add details of	f Existing FPOs	Irrigation Status:				
 Ground Wate Survey) 	r table (at the time of Baseline	Protective Irrigation	~			
🖶 Physical Plan	and Achievement 🕻	Protective Irrigation Assured Irrigation		ation of Land	No. of Crop	
🕂 Progress duri	ng Project implementation $\boldsymbol{\boldsymbol{<}}$	No Irrigation				
📰 Reports 🕻		Select v	Select	~	Select	

Watershed Development Component Department of Land Resources (भूमि Ministry of Rural Development(प्रामीप Government of India(भारत सरकार)	संसाधन विभाग)	Tojana (WDC-PMKSY TESTING SITE			Digital India Power To Empower	
	Add Baseline Survey Plot w	liso			Welcome, PIA Banka	(PIA Role) 🔻
Add Initial Project Details <	Auu Daseillie Sulvey Flot v	lise				
Base Line Survey 🗸	Projects:		Village:			
Add Plot wise details	BANKA-WDC - 4 /2021-22	~	Bhat Korama		~	
Finalization of Plot wise details	Plot No./ Survey No. / Gata No.:		Plot Area (in ha.):			
Add details of Existing SHGs	1		25			
□ Add details of Existing FPOs	Irrigation Status:					
□ Ground Water table (at the time of Baseline Survey)	No Irrigation	~				- 1
🚆 Physical Plan and Achievement 🕻		.				
💾 Progress during Project implementation <	Ownership	Classific	ation of Land	No. of Crop		
Reports <	Select ~	Select	~	Select	~	- 1
	Select Private					-
Data presented in this site has been Website hosted and maintained by Nat			ces, Ministry of Rural Development(MoRD), G 50 or above versions of these browsers with			
Watershed Development Componen Department of Land Resources (भूरि Ministry of Rural Development(प्रामी Government of India(भारत सरकार)		Yojana (WDC-PMKS) (TESTING SIT)			Digital India Power To Empower	
	Add Deceline Survey Diets	Viao			Welcome, PIA Banl	ka(PIA Role) 🔻
Add Initial Project Details	Add Baseline Survey Plot	wise				•
🖶 Base Line Survey <	Projects:		Village:			
□ Add Plot wise details	BANKA-WDC - 4 /2021-22	Ŷ	Bhat Korama		~	
Finalization of Plot wise details	Plot No./ Survey No. / Gata No.:		Plot Area (in ha.):			
Add details of Existing SHGs	1		25			
Add details of Existing FPOs	Irrigation Status:					
Ground Water table (at the time of Baseline Survey)	No Irrigation	~				- 1
Physical Plan and Achievement Constraints		Classifi	ication of Land	No. of Crop		
\blacksquare Progress during Project implementation \checkmark						
	Community ~	Select	~	Select	*	
	nupdated by respective State Governments/UT Administrational informatics Center. Best viewed on Google Chrome Ve Copyright 2019 © Department of	Forest Land		Government of India. th resolution 1024 X 768		•

- Chose Ownership from the dropdown menu & Type Owner name (In case of private only)
- Chose classification of land from the dropdown menu & Type sub-classification of land (In case of others only)

	Watershed Development Com	oonent-Pradhan Mantri Krishi Sincha	vee Yojana (WDC-PMKSY	ð			
	Department of Land Resource		(TESTING SITI			Digital India	
	Ministry of Rural Development					Power To Empower	
सल्यमेव जयते	Government of India(भारत सरव	कार)					
Add Initial Pro	olegt Details	Add Baseline Survey P	lot wise			Welcome, PIA Banka(PIA	Role) •
Base Line Sur							- 14
Add Plot wise		Projects:		Village:			
	of Plot wise details	BANKA-WDC - 4 /2021-22	~	Bhat Korama		~	
		Plot No./ Survey No. / Gata No.:		Plot Area (in ha.):			
	f Existing SHGs	1		25			
	f Existing FPOs	Irrigation Status:					
] Ground Water Survey)	r table (at the time of Baseline	No Irrigation	~				
Physical Plan a	and Achievement <			,			
	ng Project implementation <	Ownership	Classificatio	on of Land	No. of Crop		
Reports <		Community ~	Cultivable Wasteland	÷	Single Crop	~	
					No Crop		
	Data presented in this site	e has been updated by respective State Governments/UT Admi led by National Informatics Center, Best viewed on Google Chro	nistration and Department of Land Resour	rces, Ministry of Rural Developmen x 50 or above versions of these bro			
01220		Convertent 2019 © Denarts Convertent 2019 © Denarts	nent of Land Resources. All Rights Reserve	nd	wsen waapie crop		
	Department of Land Resource		(TESTING SIT)			Digital India	
	Ministry of Rural Developme	nt(ग्रामीण विकास मंत्रालय)				Power To Empower	
trant star	Government of India(भारत स					Welcome, PIA Banka(PIA F	Role) 👻
the second second second second	Project Details <	No Irrigation	,				-
 Base Line Add Plot w 	Contraction and the second	Ownership	Classificati	on of Land	No. of Crop		
1.0 / 1.1.000000000000000000000000000000	on of Plot wise details	Community	Cultivable Wasteland	÷	Single Crop	~	
🗆 Add detail	ls of Existing SHGs		No. 1. S				
Add details	ls of Existing FPOs		and the second	ngle Crop			
Survey)	ater table (at the time of Baseline	Crop Area (in ha) Crop Type (col-A)	Crop production per Hectare (in Quintal) (col-B)	Avg. Income per Quintal (in Rs.) (col-C)	Total Income (in Rs.) (col-A*col-B*col-C)	Action	
	ian and Achievement <	Sele V				Add Crop Detail	
Reports <	luring Project implementation \triangleleft	Select Cereals					
		Pulses Oilseeds Fiber Crops					
	Data presented in this	Pasture Horticulture = State Governments/UT Adr	ninistration and Department of Land Resou	roes, Ministry of Rural Developmen	t(MoRD), Government of India.		
	Website hosted and maint	ained by National Plantation er. Best viewed on Google Ch	rome Version 50 or above and Mozilla Firefo tment of Land Resources. All Nights Reserve	xx 50 or above versions of these bro ed.	wsers with resolution 1024 X 768	a.	
	Watershed Development Com	nponent-Pradhan Mantri Krishi Sinch	WDC-PMKS	V)			
	Department of Land Resourc		(TESTING SIT			Digital India	
	Ministry of Rural Developmen	nt(ग्रामीण विकास मंत्रालय)		_,		Power To Empower	
सत्यमेव जयते	Government of India(भारत सर	रकार)				Welcome, PIA Banka(PIA	Pole) T
🕂 Add Initial P	Project Details <	Ownership	Classified	ion of Land	No. of Crop	Wolcollo, PTA Ballka(PIA	. 10010) -
Base Line S	Survey <	Ownership	Classificati		No. of Crop		
Add Plot wis	se details	Community	- Cultivable Wasteland	`	- Double Crop	~	
Finalization	n of Plot wise details		For Do	while Green			
Add details	of Existing SHGs	Season:	For Do	uble Crop			
Add details	of Existing FPOs	Select		~			
	ter table (at the time of Baseline	Select Rabi					
Survey)	n and Achievement <	Kharif Crop Area (in ha)	(in Quintal)	Avg. Income per Quintal (in Rs.)	Total Income (in Rs.)		
	ring Project implementation <	Crop Type (col-A)	(col-B)	(col-C)	(col-A*col-B*col-C)	Action	
Reports <		Sele ~				Add Crop Detail	
							-

• Chose No. of Crop from the dropdown menu & Chose season name (In case of double crop/multiple crop only)



Watershed Development Component-Pradhan Mantri Krishi Sinchayee Yojana 2.0 - MIS Department of Land Resources (धूमि संसाधन विधाग) (TESTING SITE) Ministry of Rural Development(धार्माणेविकास मंतालय) Government of India(धारत सरकार)



ne Survey <	Add Baseline	e Survey Plo	ot wise							
details	Projects:				Village:					
details	JAMUI-WDC - 5 /2	021-22		~	Kakan					
8	Plot No./ Survey No.	/ Gata No.:			Plot Area (in ha	.):				
	51P				1000					
ime of Baseline	Irrigation Status:									
evement <	Protective Irrigation			~						
implementation \leq										
	Ownership	Owner I	lame	Classificatio	on of Land	Sub Cla	ssification of	Land	No. of Crop	
	Private ~	RAJ		Others	~	Vill- Kak	an		Multiple C	rop ~
				For Mult	tiple Crop					
he time of Baseline	Season:				,					
ent <	Select			×						
и х	Select									
mentation <	Rabi				Avg. Incom	e per	Total Incor	ne (in		
	Kharif				Quintal (in		Rs.)			
	Summer				(col-C)		(col-A*col-B	*col-C)	Action	
	Seleci v								Add Crop	Detail
ails				Added C	rop Detail					
3								Tetal la	ncome (in	
			Crop Area (in		production per	Avg.	Income per		Rs.)	
e of Baseline	Season	Crop Type	ha) (col-A)		re (in Quintal) (col-B)		ital (in Rs.) (col-C)		col-B*col- C)	Action
e of Baseline	564501	crop type	(CONA)		(001-0)		(001-0)		9	
ent <	Rabi	Cereals	100	12.33		15.99	9	19715	.6700000	delete
ementation <			400	100		150		45000		delete
	Kharif	Pulses	100	100		150		15000	00	
										delete

- Fill description data and click on add crop detail button
- User can also delete wrongly added crop detail by clicking on delete button
- User can fill all season data then clicking on save as draft button

8.2 Finalization of Baseline Survey Village wise

- Select the project/village from dropdown menu and click on Get Details button
- After that your entered data is shown below
- User can also delete/edit wrongly added crop data by clicking on delete/edit button
- After checking the data click on complete/Locked the data of selected village button

															A- A A+		
्रि ् ् यमेव जयते	Watershed Development Component-Pradhan Mant Department of Land Resources (भूमि संसापन विभाग) Ministry of Bural Development(प्रामीष विकास मंत्रावद) Government of Indiai भारत सरकार)			10 - MIS NG SITE)												<i>ig<u>ital India</u> wer</i> To Empower	
																Welcome, Om	lata(PIA Ro
Add Initial Project De	etails 🗸							Fir	alization of	Baseline Surv	ey village w	ise					
Base Line Survey 🕻		Projects:					١	fillage:					Ge	t Details			
Add Plot wise details	ls	PITH	ORAGARI	-WDC -	5 /2022-23	3	~	Kumalta [N/	DHAR				•				
Finalization of Plot v	wise details																
Add Micro Irrigation	n Area Details	Village	Plot/Gata	Plot Area	Irrigation		Owner	Classification	No. of	Forest			Area (în	Crop Production	Avg. Income	Total Income	
] Add details of Existi	ing SHGs		No.	(in ha.)	Status	Ownership	Name	of Land	Сгор	Land type	Season	Crop Type	ha) (Col-A)	per Hectare (in Quintal) (Col-B)	per Quintal (in Rs.) (Col-C)	(in Rs.) (A*B*C)	Action
Add details of Existi	ing FPOs				No				Double								Edit
Ground Water table	e (at the time of Baseline Survey)	Kumalta	EJH	120.00	Irrigation	Community		Rainfed	Сгор		Rabi	Horticulture	120.00	1.70	15.00	3,060.00	Delete
Physical Plan and Act	hievement 🕻			120.00							Kharif	Cereals	120.00	15.00	20.00	36,000.00	Edit
Progress during Proje	ect implementation <	_											_				Delete
PFMS <		T	otal	120.0000									240.0000	16.7000	35.00	39,060.00	
Reports 🕻		Complete	/Locked the da	ia of selected vi	ilage												
		2. Data re	fill all plot data elated to selecte her entry can b	d village would	l be saved and		ayed above	.									

8.3 Add Micro Irrigation Area details

- Select project from the dropdown menu
- Select village from the dropdown menu
- Select Plot no. / Survey no. / Gata no. from the dropdown menu
- After that your plot area (in ha) will be visible
- After that enter the area under micro irrigation, keep in mind that it should not be more than the micro irrigation plot area (in ha)
- After that save the data by clicking on Save as Draft button
- After checking the data, complete the details by clicking on the Complete button

11 A					
A CONTRACTOR	Watershed Development Component-	-Pradhan Mantri Krishi Sino	chayee Yojana 2.0 - MIS		
	Department of Land Resources (भूमि	संसाधन विभाग)	(TESTING SIT	Е)	Digital India
	Ministry of Rural Development(ग्रामीण	। विकास मंत्रालय)			Power To Empower
सत्यमेव जयते	Government of India(भारत सरकार)				
					Welcome, Omlata(PIA Role)
Add Initial	Project Details <				
Base Line	Survey <	Micro Irrigation Det	tail at the Time of Bas	eline Survey	
Add Plot w	ise details				
Finalization	n of Plot wise details	Projects:		Village:	
		PITHORAGARH-WDC - 5 /202	22-23	✓ Metali [METALEE]	~
Add Micro	o Irrigation Area Details	Plot No:		Plot Area (in ha.):	
Add details	s of Existing SHGs	10		~ 20	
Add details	s of Existing FPOs	10		20	
Ground Wa	ater table (at the time of Baseline	Irrigation Status:		Area Under Micro Irrigation:	
Survey)		Protective Irrigation		5	
Physical Pla	an and Achievement <	Concernant Concernant			
December de	uring Droicot implementation	Save as Draft Complete			
← → C	wdcpmksy.dolr.gov.in/TEST/microIrrigation				역 년 ☆ 🛛 💿
(3) YouTube		Sov.in e-Forms 🔞 wdcpmksy.dolr.g	ou in caur	DHAY OFFICIAL 🔍 Goog	gle Translate 🗧 Resize Images Onli 📀 PFMS
		Do you want to save			A- A A+
Con the second	Watershed Development Component-Prac		OK	Cancel	3
	Department of Land Resources (भूमि संसाध Ministry of Rural Development(ग्रामीण विक				Digital India Prover To Engrower
egrates teals	Government of India(भारत सरकार)				~
Add Initial Pr	ni-tData il 1				Welcome, Omlata(PIA Rol
Base Line Su		Micro Irrigation	n Detail at the Time of Ba	aseline Survey	
Add Plot wise		generation and a second s			
	e details				
	e details of Plot wise details	Projects.		Village:	
Finalization		PITHORAGARH-WDC	- 5 /2022-23	Metali [METALEE]	٧
 Finalization Add Micro In 	of Plot wise details	PITHORAGARH-WDC Plot No:	- 5 /2022-23	Metali [METALEE] Plot Area (in ha.):	v
 Finalization of Add Micro Inst. Add details of Add details of 	of Plot wise details rigation Area Details d'Existing SHGs d'Existing FPOs	PITHORAGARH-WDC Plot No: 12	- 5 /2022-23	Metali [METALEE] Plot Area (in ha.): 24	×
 Finalization o Add Micro Iri Add details o Add details o Ground Wate 	of Plot wise details rigation Area Details of Existing SHOs of Existing FPOs r table (at the time of Baseline Survey)	PITHORAGARH-WDC Plot No: 12 Irrigation Status:	- 5 /2022-23	Metali [METALEE] Plot Area (in ha.): 24 Area Under Micro Irrigation:	~
 Finalization of Add Micro Int Add details of Add details of Add details of Ground Wate Physical Plan 	of Plot wise details rightion Area Details E Existing SHOs é Existing FPOs e table dát ho time of Baseline Survey? and Achievement 4	PITHORAGARH-WDC Plot No: 12 Irrigation Status: Protective Irrigation	_	Metali [METALEE] Plot Area (in ha.): 24	~
 Finalization of Add Micro Int Add details of Add details of Add details of Ground Wate Physical Plan 	of Plot wise details rigation Area Details of Existing SHOs of Existing FPOs r table (at the time of Baseline Survey)	PITHORAGARH-WDC Plot No: 12 Irrigation Status:	_	Metali [METALEE] Plot Area (in ha.): 24 Area Under Micro Irrigation:	~
 Finalization of Add Micro Int Add details of Add details of Add details of Ground Wate Physical Plan 	of Plot wise details rightion Area Details E Existing SHOs é Existing FPOs e table dát ho time of Baseline Survey? and Achievement 4	PITHORAGARH-WDC Plot No: 12 Irrigation Status: Protective Irrigation	_	Metali [METALEE] Plot Area (in ha.): 24 Area Under Micro Irrigation:	~
 Finalization of Add Micro Iri Add details of Add details of Ground Wate Physical Plan 	of Plot wise details rightion Area Details f Existing SHOs f Existing FPOs r table (at the time of Baseline Survey) and Achievement 4 ing Project implementation 4	PITHORAGARH-WDC Piot No: 12 Irrigation Status: Protective Irrigation Save as Draft Comp	glete	Metali [METALEE] Plot Area (in ha.): 24 Area Under Micro Irrigation: 2	
 Finalization of Add Micro Iri Add details of Add details of Ground Wate Physical Plan 	of Plot wise details rigation Area Details f Existing SHOs e Existing FPOs we table (at the time of Baseline Survey) and Achievement < Ing Project implementation <	PITHORAGARH-WDC Piot No: 12 Imgation Status: Protective Imgation Save as Draft Comp chasn Manteri Krint	_	Metali [METALEE] Plot Area (in ha.): 24 Area Under Micro Irrigation:	
 Finalization of Add Micro Iri Add details of Add details of Ground Wate Physical Plan 	of Plot wise details rightion Area Details Existing EHOs et Existing FPOs et value dat the time of Baseline Burvey) and Achievement < ing Project implementation < Watershed Development Component-Pra Department of Land Resources (भूमि संसार	PTHORAGARH-WDC Pict No: 12 Imgation Status: Protective Imgation Save as Draft Comg chan Mantri Krist	yete WDC-PMKSY	Metali [METALEE] Plot Area (in ha.): 24 Area Under Micro Irrigation: 2	The first lines
 Finalization of Add Micro Iri Add details of Add details of Add details of Ground Wate Physical Plan 	of Plot wise details rigation Area Details f Existing SHOs e Existing FPOs we table (at the time of Baseline Survey) and Achievement < Ing Project implementation <	PTHORAGARH-WDC Pict No: 12 Imgation Status: Protective Imgation Save as Draft Comg chan Mantri Krist	glete	Metali [METALEE] Plot Area (in ha.): 24 Area Under Micro Irrigation: 2	The first line
Pinalization (Add Micro Irr) Add Micro Irr) Add details (Cound Wate Cound Wate Progress durf Progress durf	ef Plot wine details rigation Area Details f Existing SHOs # Existing FPOs we table (at the time of Baneline Survey) and Achievement < and Achievement < main Achievement of and Achievement of Materiahed Development Component-Pra Department of Land Resources (4]4 संसा Ministry of Rural Development(मॉर्म)पा विक Government of India(भारत सरहा)	PTHORAGARH-WDC Pict No: 12 Imgation Status: Protective Imgation Save as Draft Comg chan Mantri Krist	yete WDC-PMKSY	Metali [METALEE] Plot Area (in ha.): 24 Area Under Micro Irrigation: 2	The first list Description of the first list First in the second secon
Pinalization (Add Micro Irr) Add Micro Irr) Add details (Add tottal Pin Add Initial Pin	of Plot wise details rightion Area Details Existing BHOs ⊄ Existing BHOs te table dat to time of Baseline Burvey? and Achievement < Ing Project Implementation < Watershed Development Component-Pra Department of Land Resources (날년 국국대 Ministry of Rural Development(대위)에 답혁 Government of India(내रच सरकार)	PITHORAGARH-WDC Piot No: 12 Imgation Status: Protective Imgation Save as Draft Comp dhan Mantri Krist धन विभाग) रास मंत्रालय) Dat	wDC-PMKSY ta saved as Draft successfully !	Metal [METALEE] Piot Area (in ha.): 24 Area Under Micro Irrigation: 2 X X C X	Los tas last Digital India Digital India Neurose, Omitatal?"IA 1
Pinalization of a ddd Micro Irsi a ddd detaille of Ground Wate Progress duri Progress duri Add Initial Pin Add Initial Pin Base Lino So	ef Plot wise details rigation Area Details f Existing BPOs * Existing BPOs t table dat the time of Baseline Burvey) and Achievement < ing Project implementation < Watershed Development Component-Fra Department of Land Resources (4ff 47407 Ministry of Bural Development(914107 47407) veloct Details < rray <	PITHORAGARH-WDC Piot No: 12 Imgation Status: Protective Imgation Save as Draft Comp dhan Mantri Krist धन विभाग) रास मंत्रालय) Dat	yete WDC-PMKSY	Metal [METALEE] Piot Area (in ha.): 24 Area Under Micro Irrigation: 2 X X C X	Contract India Desired India Desired India Welcome, Omitatad PIA I
Pinalization d Pinalization d Add Micro Irr Add defaulta d Add defaulta d Coround Wate Pignical Plan Pignical Plan Progress dur Pignical Plan Pign	ef Plot wise details rightion Area Details f Existing BPOs * Existing BPOs * Existing PPOs and Achievement < ing Project implementation 4 Watershed Development Component-Pra- Department of Land Resources (4ff 4f4ff Ministry of Rural Development(Sff)ful fate Government of India, (4f4f 4f4ff 7) reject Details 4 rivey 4 s details	PITHORAGARH-WDC Piot No: 12 Imgation Status: Protective Imgation Save as Draft Comp dhan Mantri Krist धन विभाग) रास मंत्रालय) Dat	wDC-PMKSY ta saved as Draft successfully !	Metal [METALEE] Piot Area (in ha.): 24 Area Under Micro Irrigation: 2 X X C X	Ka ka ka Digital Inter Digital Inter Welcome, Omiatau?PA F
 Pinalization de la defauit de l	ef Plot wise details rightion Area Details f Existing BPOs * Existing PPOs and Achievement \$ ing Project implementation \$ Waterahed Development Component-Pra Department of Land Resources (إلم संसा Ministry of Rural Development(सामी)य विक Government of India(भारत संसकार) spect Details \$ arway \$ c details of Plot wise details	PITHORAGARH.WDC Pict No: 12 Iringation Status: Protective Iringation Save as Draft Comp chan Manteri Krint पन विभाग) Draft मंत्राराय) Dat	WDC-PMKSY WDC-PMKSY ta saved as Draft successfully ! n Detail at the Time of B	Metal [METALEE] Piot Area (in ha.): 24 Area Under Micro Irrigation: 2 X x asseline Survey	The second secon
 Pinalization de la definicación de la dedicación de la dedicaci	ef Plot wise details rightion Area Details f Existing BFOs # Existing FFOs while fait to time of Baseline Survey) and Achievement < ing Project implementation { Waterahed Development Component-Pra- Department of Land Resources (4ff 4f8f Ministry of Rural Development(Hif)II far Government of India(4176 4f8f7) veloct Details { rrwy { a details af Pjot wise details rightion Area Details	PITHORAGARH-WDC Pict No: 12 Imgaion Status: Protective Ingation Guan Manteri Krist पार विभाग) गरा मंत्राराय) Micro Irrigation Proyects: PITHORAGARH-WDC	WDC-PMKSY WDC-PMKSY ta saved as Draft successfully ! n Detail at the Time of B	Metal [METALEE] Piot Area (in ha.): 24 Area Under Micro Imgation: 2 Xea Under Micro Imgation: 2 Village: Village: Metal (METALEE]	Weicome, OmiatadP1A I
Pinalization de la construcción de la construc	ef Plot wise details rigation Area Details f Existing BFOs * Existing FFOs to table (at the time of Baseline Survey) and Achievement 《 ing Project implementation 《 Watersched Development Component-Pra- Department of Land Resources ()fH संसा Ministry of Rural Development()Hill () Resources ()fH संसा Ministry of Rural Development() wiject Details { revy < edetails of Plot wise details rigation Area Details () Existing BHOs	PITHORAGARH.WDC PithORAGARH.WDC Pite No: 12 Imgation Status: Protective Imgation Save as Draft Comp chan Manteri Krint Krint (Anno) Micro Irrigation Prejects: PITHORAGARH-WDC Piet No	WDC-PMKSY WDC-PMKSY ta saved as Draft successfully ! n Detail at the Time of B	Metal [METALEE] Piot Area (in ha.): 24 Area Under Micro Irrigation: 2 X Area Under Micro Irrigation: 2 X Area Under Micro Irrigation: 2 Village: Village: Village: Piot Area (in ha.):	Weicome, Ominitati? I for
Pinalization d Pinalization d Add Micro Irr Add details of Add details of Add details of Program duri Program duri Add Initial Pr Base Line Su Add Net on Su	ef Plot vise details rigistion Area Details f Existing BPOs * Existing PPOs * Existing PPOs and Achievement < ing Project implementation € Waterished Development Component-Pra Department of Land Resources (ਮूमि संसा Ministry of Rural Development(पामि) विव Government of India(भारत संस्कार) vicet Details € array < eletatis af Plot vise details rigistion Area Details * Existing BHOs & Existing BHOs	PITHORAGARH-WDC Pitt No: 12 Imgation Status: Protective Imgation Save as Draft Comp chans Manteri Krist Micro Irrigation Projects: PITHORAGARH-WDC Piet No: 12	WDC-PMKSY WDC-PMKSY ta saved as Draft successfully ! n Detail at the Time of B	Metal [METALEE] Piot Area (in ha.): 24 Area Under Micro Imgation: 2 Xilage: Village: Village: Piot Area (in ha.): 24	Weicome, CmitatadPIA I
Pinalization of Add Micro Iri Add Micro Iri Add details of Add details of Add details of Porground Wate Porground Wate Base Line Sto Add Initial Pr Base Line Sto Add Initial Pr Add Initial	ef Plot wise details rightion Area Details f Existing BPOs et Existing PPOs et table (at the time of Flaneline Sturvey) and Achievement < mag Project implementation (Waterschied Development Component-Pra- Department of Land Resources () ਸਿੰਸ संसा Ministry of Rural Development() wiject Details (ervey (etetails ef Pois wise details rightion Area Details eteta	PITHORAGARH.WDC PithORAGARH.WDC Pito No: 12 Imgation Status: Potective Imgation Save as Draft Comp chan Mantri Krist Krist Ramping Micro Irrigation Projects: PithORAGARH.WDC Piet No 12 Imgation Status:	WDC-PMKSY WDC-PMKSY ta saved as Draft successfully ! n Detail at the Time of B	Metal [METALEE] Piot Area (in ha.): 24 Area Under Micro Irrigation: 2 X Area Under Micro Irrigation: 2 X Area Under Micro Irrigation: 2 Village: Village: Village: Piot Area (in ha.):	The fact has Described index Welcome, Oministad/PAA is Welcome, Oministad/PAA is
Pinalization d Pinalization d Add Micro Ir Add default o Pinalization d Add default o	ef Plot vise details rigistion Area Details f Existing BPOs * Existing PPOs * Existing PPOs and Achievement < ing Project implementation € Waterished Development Component-Pra Department of Land Resources (ਮूमि संसा Ministry of Rural Development(पामि) विव Government of India(भारत संस्कार) vicet Details € array < eletatis af Plot vise details rigistion Area Details * Existing BHOs & Existing BHOs	PITHORAGARH-WDC Pitt No: 12 Imgation Status: Protective Imgation Save as Draft Comp chans Manteri Krist Micro Irrigation Projects: PITHORAGARH-WDC Piet No: 12	WDC-PMKSY WDC-PMKSY ta saved as Draft successfully ! n Detail at the Time of B	Metal [METALEE] Piot Area (in ha.): 24 Area Under Micro Imgation: 2 Xilage: Village: Village: Piot Area (in ha.): 24	The fact has Desired Index Welcome, OmilanadPIA R

8.4 Add Existing Self Help Group (SHG)

- Select project from the dropdown menu
- Chose Group type, Enter no. of existing SHG and click on Go button
- Fill SHG description data then clicking on save as draft button
- User can also delete wrongly added existing SHG data by clicking on delete button
- After checking the data click on complete button

erado and	Watershed Development Component-Pradt Department of Land Resources (मुमे संपर्भ सिम Ministry of Rural Development(उन्होन सिक्त संप्र Covernment of India(भार सरका)	ग)	ri Krishi		2.0 - MIS NG SITE)													ĺ	Digital Power To B	i <u>ndia</u> _{power} Werl	come PIA	Jamui(PIA Rok
Add Initial Project De	rtails (-			<u>Add</u>	/ Edit E	Existing Self Hel	o Grou	up(SH	I <u>Gs</u>)								annaria are non
 Base Line Survey Add Plot wise details 																						
Finalization of Plot w		Project	- JAMUHW	DC - 5/2021-22			v G	roup T)	ype:- Existing	SHG			v	No. of Exi	sting SHG:	- 2				Go		
] Add details of Rxist	ing SHGs													Total Me	mbers			No. of				
Add details of Rxistin Ground Water table (ng FFOs (at the time of Baseline Survey)	\$.No.	Name c	If SHG	Department/	Scheme		Da	ate of registrati	ion ¹	Amount of Revolving Fund (in Rs.)			Others	Total	Women(Out	Core Activity	SHG members having PM Bima	Thrift & Cre (Y/N)	dit Avg. turnover of \$HG	Avg. Income Per Annum	Whether Fedrated
Physical Plan and Act		1	SHG	Dorto- D	eendayal Antjodaya Yojana	- NRLM	×	01-	-04-2022	T	450	2	8	10	20	10	Others 💌	Yojana 20	Yes	v 80	30	Yes v
Reports 🤇		2	SHG1	Deptt of F	sheries - Pradhan Mantri	Matsya Sampda Yojani	×	03-	-08-2022		540	5	10	15	30	16	Livestock v	25	No	v		
				Reset	S	we as Draft																
Add details of Ground Wates	f Existing FPOs r table (at the time of Baseline Survey)	S.No.	Name of	Department/ Scheme	Date of registration	Amount of Revolving Fund (in			Total N	lembe	ers Women(Out	Co Activ		No. oʻ mem havin	bers	Thrift & Credit	Avg. turnove	er D	ome W	'hether edrated		
Physical Plan	and Achievement <		SHG	301101110	registration	Rs.)	SC	ST	Others	Total	of Total)	Acu	VILY	Bima '		(Y/N)	of SHG			uratou		
Progress duri Reports (ng Project implementation $\boldsymbol{<}$	1	SHG	DoRD- Deendayal Antyodaya Yojana- NRLM	Apr 1, 2022	450	2	8	10	20	10	Other	s	20		Yes	80	90	Ye	s		
		2	SHG1	Deptt of Fisheries - Pradhan Mantri Matsya Sampda Yojana	Aug 3, 2022	540	5	10	15	30	16	Lives	tock	25		No			No		Delete	Complete

8.5 Add Existing Farmer Producer Organization (FPO)

- Select project from the dropdown menu
- Chose Group type, Enter no. of existing FPO and click on Go button
- Fill FPO description data then clicking on save as draft button
- User can also delete wrongly added existing FPO data by clicking on delete button
- After checking the data click on Lock data button

		S No.		Dept. /Org./Scheme	Registration	Date of Registration		embers of		pre Activity		t		of Farmer sociated with FPO
						Delete	Lock_Data							
		2	FP01	Rural Development	3	Aug 18, 2022		15	Pesticide	8		100	30	
Reports <				Deptt of										
	and Achievement <	1	FPO	Deptt of Agriculture	2	Mar 2, 2022		10	Marketing	1		50	20	
Ground Water	table (at the time of Baseline Survey)	S No.	Name of FPOs	/Scheme.	No.	Date of Regist	ration	members of FPO	Core Ac	tivity		of FPO(rs.)		d with FPO
Add details or	-			Dept. /Org.	Registration			No. of				Avg. turnove	er No of Farn	ner
 Finalization of Add details of 	f Plot wise details						Dr	aft Data						
						Save as	Draft							
Reports 🔇		2	FP01	Dep	ott of Rural Develo	opment v	3	18-08-	-2022	15	Pesticides	- 1	00	30
Progress durin	ng Project implementation $\boldsymbol{<}$	1	FPO	Dep	ott of Agriculture	×	2	02-03-	-2022	10	Marketing	- 5	0	20
Physical Plan a	and Achievement <		570						0000					
	table (at the time of Baseline Survey)	S.No.	Name of FPO	De	partment/ Orga Scheme		Registration N	o. –	ate of istration	No. of members of FPO	Core Activ		/g. turnover of FPO(in rs.)	associated with FPO
	f Existing FPOs	Filiped	L- JANOFIVDC - 372021-2	2 V	Group type.	- Existing PPO		* NO. 1	of Existing F	F0 2		00		No of Farmer
Add details of	f Plot wise details	Draing	t- JAMUL-WDC - 5 /2021-2	12 v	Crown Types	- Existing FPO		No	of Existing F	RO: 2		Go		
Add Plot wise														
Base Line Sur					<u>A</u>	dd/ Edit Exi	sting Farm	er Produ	<u>cer Org</u>	anization(FPOs)				
Add Initial Pro	oject Details 🗸													
ल्यमेव जयते	Government of India(भारत सरकार))											Welcon	e, PIA Jamui(PIA Ro
	Ministry of Rural Developmen												Power To Em	power
	Department of Land Resource	s (भूमि संसा	धन विभाग)		(TESTIN	IG SITE)							Digital I	ndia

8.6 Add Ground Water Table (At the time of Baseline Survey)

- Select project from the dropdown menu and Chose At the time of Baseline Survey
- Fill ground water table data (At the time of Baseline Survey)
- Decimal (.) is allowed in only five fields. (pre-monsoon, post-monsoon, pH, Nitrate and Fluoride)
- Click on save button for save Ground Water Table Baseline Survey data
- User can also delete wrongly added GWT data by clicking on delete button
- After checking the data click on complete button.

0												A- A A+		
	Watershed Development Component-Pradhan N													
THE	Department of Land Resources (भूमि संसाधन विभ		(TESTI	ING SITE)							Digit	al India 6 Engover	
	Ministry of Rural Development(ग्रामीण विकास मंत्र	लय)										U	o cripower	
सन्वमेव अपने	Government of India(भारत सरकार)													
													Welcome,	Omlata(PL
Add Initial Projec	zt Details <					A	d Ground V	Vater Table						
Base Line Survey	y<													
Add Plot wise det	tails													
Finalization of P	int wise details													
				Project:	PITHORAGARH-	VDC - 5 /2	022-23 🗸 🖌	At the time of:- Bas	e line Survey	~				
Add Micro Irriga														
Add details of Ex	dsting SHGs													
Add details of Ex	xisting FPOs	Depth of Ground	d Water (in meter)				۷	Vater Quality (except	pH are in mg/l)					
🛛 Ground Water t	table (at the time of Baseline Survey)	Pre-Monsoon	Post-Monsoor	n pH	Total Alkalir	ity To	tal Hardness	Calcium	Chloride	Nitrate	Tota	I Dissolved	Fluoride	
Physical Plan and	d Achievement 🕻									Contraction of the				
Progress during I	Project implementation <	1.22	2.3	12.3	10	1	2	15	17	5.6	20		7.5	
PFMS <														
		Sav	/e											
Reports 🔇														
Physical Plan and	a Achievement C			Depth of Groun	d Water (in meter)			Wa	ter Quality (exce	pt pH are in mg	/I)			
Progress during l	Project implementation <	Project Name												- Acti
PFMS <			P	re-Monsoon	Post-Monsoon	рH	Total Alkalinity	Total Hardnes	s Calcium	Chloride	Nitrate	Total Dissolv	ed Fluoride	
Reports 🔇	PITHO	RAGARH-WDC - 5 /2022-2	3	1.22	2.30	12.30	10	12	15	17	5.60	20	7.50	Delete
														Compl
														_

9. Physical Action Plan & Achievement (Module)

9.1 Create Physical Annual Action Plan (As per DPR)

- Before filling the physical plan, go to the Project Preparedness sub-menu and save the DPR status to Yes, only then you will be able to fill the physical plan for the projects.
- Click on Create Physical Annual Action Plan button
- Select project and financial year from dropdown menu
- Then add list of activity by using the name of head, name of activity dropdown menu and fill plan quantity/Area to be developed
- Click on add new row and repeat the same process for adding more rows
- After adding all the entries click on save as draft button
- User can also delete wrongly added PAP data by clicking on delete button

- Check the final list of activity and click on checkbox as YES in "Whether all the activities have been covered for FY (2021-22) as per DPR?"
- Add remarks if any and then click on forward button

Department of Land R	nt Component-Pradhan Mantri Krishi S lesources (भूमि संसाधन विभाग) elopment(सामीण विकास मंत्रालय) मारत सरकार)	(TESTING					D Welcome, P	Digital Indi ower To Empow
Add Initial Project Details 🗲	Create Physical Annual Action Plan View H							
Base Line Survey <	Create Physical Annual Action Plan View P	Head/Activity View Plan De	etail/ Movement					
Physical Plan and Achievement <	Create Physical Annual Ac	tion Plan(Kindly I	Enter Anr	nual Ac	tion	Plan fro	om your l	DPR)
Add/View Physical Action Plan (as per PR)	Projects:		Financial Year:					
Create Work-Id	JAMUI-WDC - 5 /2021-22	~	2021-22					
Status of Work-Id								
Add/View Physical Achievement		List of	Activity					
Progress during Project implementation <					Jnit		Plan	
Reports <	Name of Head	Nam	e of Activity	(ha/ nos/ m	Rmt/ (eter)	ubic	Quantity/ Area develope	
	Select Head	✓Se	elect Activity ~					
Add Initial Project Details S	Add New Row Save as Draft							
aad initial Project Details s Base Line Survey <	Add New Row Save as Draft	<u>Final Li</u>	ist of Activity					
Base Line Survey <					Ilait		Plan	
Base Line Survey < Physical Plan and Achievement <	Add New Row Save as Draft Name of Head		i <mark>st of Activity</mark> Name of Activity		Unit	Quantity/	Plan / Area to be eloped	
asse Line Survey 〈 Physical Plan and Achievement 〈 Add/Vlew Physical Action Plan (as per DPR)		N			Unit	Quantity/	/ Area to be	delete
ase Line Survey 〈 Physical Plan and Achievement 〈 Add/View Physical Action Plan (as per DPR) Create Work-Id	Name of Head Area brought under Afforestation / Agr	riculture / Pasture etc. T	Name of Activity	arge	ha	Quantity/ devo 1200	/ Area to be	
Base Line Survey 〈 Physical Plan and Achievement 〈 Add/View Physical Action Plan (as per DPR) Oreate Work-Id Status of Work-Id	Name of Head	riculture / Pasture etc. Tited)	Name of Activity	large	ha	Quantity/ deve	/ Area to be	delete
Base Line Survey < Physical Plan and Achievement < Add/View Physical Action Plan (as per DPR) Create Work-Id Status of Work-Id Add/View Physical Achievement	Name of Head Area brought under Afforestation / Agr Water Harvesting Structure (New crea Area brought under Protective Irrigatio	n (Command area - New	Name of Activity Total Afforestation Ground Water rect	Harge	ha	Quantity/ devo 1200	/ Area to be	
Base Line Survey 〈 Physical Plan and Achievement 〈 Add/View Physical Action Plan (as per DPR) Create Work-Id Status of Work-Id Add/View Physical Achievement Progress during Project Implementation 〈	Name of Head Area brought under Afforestation / Agr Water Harvesting Structure (New crea	n (Command area - New	Name of Activity Total Afforestation Ground Water rech Structure	arge	ha nos	Quantity/ devi 1200 10	/ Area to be	delete
Base Line Survey < Physical Plan and Achievement < Add/View Physical Action Plan (as per DPR) Create Work-Id Status of Work-Id Add/View Physical Achievement	Name of Head Area brought under Afforestation / Agr Water Harvesting Structure (New crea Area brought under Protective Irrigatio created WHS) Whether all the activities have been cov	In culture / Pasture etc. T ted) S n (Command area - New F vered for FY(2021-22) as per DPR	Name of Activity Total Afforestation Ground Water rech Structure Farm ponds		ha nos	Quantity/ devi 1200 10	/ Area to be	delete
Base Line Survey 〈 Physical Plan and Achievement 〈 Add/View Physical Action Plan (as per DPR) Create Work-Id Status of Work-Id Add/View Physical Achievement Progress during Project Implementation 〈	Name of Head Area brought under Afforestation / Agr Water Harvesting Structure (New crea Area brought under Protective Irrigatio created WHS)	In culture / Pasture etc. T ted) S n (Command area - New F vered for FY(2021-22) as per DPR	Name of Activity Total Afforestation Ground Water rech Structure Farm ponds		ha nos	Quantity/ devi 1200 10	/ Area to be	delete
Base Line Survey 〈 Physical Plan and Achievement 〈 Add/View Physical Action Plan (as per DPR) Create Work-Id Status of Work-Id Add/View Physical Achievement Progress during Project Implementation 〈	Name of Head Area brought under Afforestation / Agr Water Harvesting Structure (New crea Area brought under Protective Irrigatio created WHS) Whether all the activities have been cov	In culture / Pasture etc. T ted) S n (Command area - New F vered for FY(2021-22) as per DPR	Name of Activity Total Afforestation Ground Water rech Structure Farm ponds		ha nos	Quantity/ devi 1200 10	/ Area to be	delete
Base Line Survey 〈 Physical Plan and Achievement 〈 Add/View Physical Action Plan (as per DPR) Create Work-Id Status of Work-Id Add/View Physical Achievement Progress during Project Implementation 〈	Name of Head Area brought under Afforestation / Agr Water Harvesting Structure (New crea Area brought under Protective Irrigatio created WHS) Whether all the activities have been coo In future you would not be allowed to ac	In culture / Pasture etc. T ted) S n (Command area - New F vered for FY(2021-22) as per DPR	Name of Activity Total Afforestation Ground Water rech Structure Farm ponds		ha nos	Quantity/ devi 1200 10	/ Area to be	delete

Click on View Plan Detail/Movement for viewing movement of physical annual action plan

Require a surf	Watershed Development C Department of Land Reso Ministry of Rural Develop Government of India(भारत स	irces (भूमि संसाध nent(ग्रामीण विकास	ा विभाग)			ana 2.0 - MIS TING SITE)				Digital India Fower To Empower
										Welcome, PIA Jamui(PIA Role)
 Add Initial Pr Base Line Sur Physical Plan 			Create Physical Annual Ac Movement of Ph				Plan Detail/ N	Movement		
Add/View Phy	vsical Action Plan (as per DPR)						1			
Create Work	-Id		Project	Year	Status	Currently at Level	Remarks	View Plan Detail	View Movement	
🚦 Status of Wo	rk-Id		JAMUI-WDC - 5 /2021-22	2021-22	Pending	District	Jamui-5	view	view	
🛿 Add/View Phy	vsical Achievement									
🖶 Progress duri	ng Project implementation <									

Reports <

9.2 Physical Annual Action Plan (WCDC Level for Approval)

- Click on Approval/Rejection link under the action head
- Choose Action as Approved or Reject from the dropdown
- Mandatorily put remarks if in case of rejection and click on submit button

□ Forward/	Watershed Develop Department of Land Ministry of Rural Do Government of India Plan and Achievement Reject of Physical Plan Reject of Physical	d Resou evelopm a(भारत र	- rces (भूमि संसाधन विभ lent(ग्रामीण विकास मंत्रा	ाग) लय) View F	Plan Detail/	<i>. .</i>	2.0 - MIS TING SITE)		i <u>tal India</u> r⊺o Empower ni(WCDC Role) ▼
	eject of Work created		Project	Year	Status	Currently at Level	Action		
🕂 Reports <			JAMUI-WDC - 5 /2021-22	2021-22	Pending		Approval/Rejection		
□ Forward/R □ Forward/R Achievement	Watershed Develor Department of Lar Ministry of Rural E Government of Ind Plan and Achievement Reject of Physical Plan Reject of Physical Reject of Work created	Action:- Appro Reject OK.	wed	nt of Phy	rsical Ar	nnual Action Plan		×	i <u>tal India</u> rie Enpower al(WCDC Role) ♥

	Watershed Developmen Department of Land Re	-	WI	C-PMK	SY	×	3 SITE)	
सत्यमेव जयते	Ministry of Rural Devel Government of India()	opment(ग्राम Physical Annu	al Action P	lan data fo approva	rwarded to SLNA for f I.		5111)	Digital India Power To Empower
								Welcome, Jamui(WCDC Role) -
🔛 Physical Pl	an and Achievement <	A				Ok		
□ Forward/Re	eject of Physical Plan	Approval/F						
□ Forward/Re Achievement	eject of Physical	Approval/Reject	ion of	Plan				
□ Forward/Re	eject of Work created	Project	Year	Status	Currently at Level	Action		
📕 Reports <		JAMUI-WDC - 5 /2021-22	2021-22	Pending	District	Approva		

9.3 Physical Annual Action Plan (SLNA Level for Approval)

- Click on Approval/Rejection link under the action head
- Choose Action as Approved or Reject from the dropdown
- Mandatorily put remarks if in case of rejection and click on submit button

Department of Land Re	t Component-Pradhan M sources (भूमि संसाधन विभाग ppment(सामीण विकास मंत्राल रत सरकार)	ग)	rishi Sinch	0	- MIS NG SITE)	Digital India Power To Empower
State Profile and Capacity Building	Approval/Rejection of Plan	View Pla	an Detail/ Mo	vement		Welcome, Bihar SLNA(SLNA
 Physical Plan and Achievement Complete/Reject of Physical Plan 	Approval/Rejecti	on of I	Plan			
Complete/Reject of Work created	Project	Year	Status	Currently at Level	Action	
Complete/Reject of Physical Achievement	BANKA-WDC - 4 /2021-22	2021-22	Completed	SLNA		
		0000 00	-			
Reports <		2022-23	Pending	SLNA	Approval/Rejection	
Reports <	BANKA-WDC - 1 /2021-22				Approval/Rejection	
Reports <	BANKA-WDC - 1 /2021-22 BANKA-WDC - 2 /2021-22	2021-22	Completed	SLNA	Approval/Rejection	

	Watershed Develor Department of Lar Ministry of Rural D	Action:-	Movemen	t of Phys	sical Annu	al Action Plan		×
सल्यमेव जयते	Government of Ind	Approved Approved						~
	ile and Capacity Building	Reject Approved.						
	lan and Achievement < Reject of Physical Plan							
	Reject of Work created						Close	11
Complete/ Achievement	Reject of Physical	_	_		-			
📰 Reports <		BANKA-WD	C - 1 /2021-22			SLNA	Approval/Rejection	
			C - 2 /2021-22					
		JAMUI-WD0	0 - 5 /2021-22	2021-22	Pending	SLNA	Approval/Rejection	

	Watershed Development Department of Land Res	sources (भू		C-PMKSY		× ³ SITE)	Pigital India Power To Empower
Rearing or of the state Prof	Ministry of Rural Develo Government of India ()	रत सरकार)			en finalized and comple	_	Welcome, Bihar SLNA(SLNA Role) -
	Plan and Achievement < Reject of Physical Plan Reject of Work created	Approval/Rejection of Plan Approval/Rejection Project		an Detail/ Mo Plan Status	Currently at Level		
	Reject of Physical	BANKA-WDC - 4 /2021-22			-	Action	
📕 Reports <		BANKA-WDC - 1 /2021-22 BANKA-WDC - 2 /2021-22	2021-22			Approval/Rejection	
		JAMUI-WDC - 5 /2021-22	2021-22	Pending	SLNA		

9.4 Create Work Id

- Click on create work button and select projects detail from the dropdown menu with financial year
- After that list of activities will appear click on create work
- Activities mapping with block and village will be shown, here we have to choose block and village from the dropdown menu and then click on Save as draft button
- After that draft list of activities with temporary id will be shown
- If any wrong work-id is created, then delete it as work-ids cannot be deleted after the approval process
- After that check all mapping activities then click on Forward button

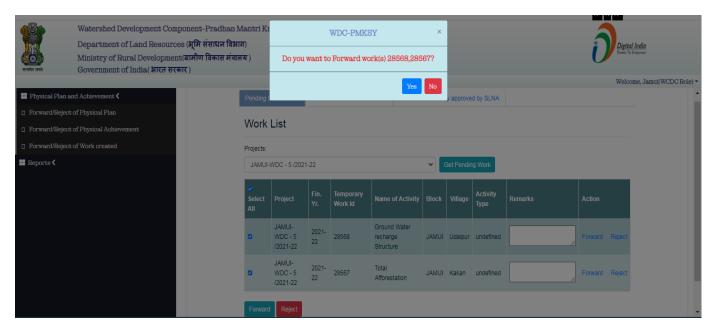
Watershed Development Co Department of Land Resour Ministry of Rural Development Government of India (MRT 3	coes (भूमि संसाधन विभाग) ent(ग्रामीण विकास मंत्रालय)		2.0 - MIS FING SIT	Е)			ð	Digital India Power To Empower
👪 Add Initial Project Details <	Create Work View Forward	ed List of Work View Reject	ed List of Work	List of Work	already approv	ed by SLNA		ə, PIA Jamui(PIA I
 Physical Plan and Achievement Add/View Physical Action Plan (as per DPR) 	Create Work		Fina	incial Year:				
Drx; Create Work-Id Status of Work-Id	JAMUI-WDC - 5 /2021-22			021-22				~
Add/View Physical Achievement			List of Activ	rities				
📑 Progress during Project implementation <	Name	of Head	Nam	ne of Activity	Unit	: Plan W	ork Created	Action
🔜 Reports <	1. Area brought under Afforesta	ition / Agriculture / Pasture etc.	1.1. Total Afform	estation	ha	1200	0	create work
	2. Water Harvesting Structure (New created)	2.1. Ground W	ater recharge S	tructure nos	10	0	create work
Base Line Survey <		Activities Ma	apping With	Block and V	<u>'illage</u>			
Physical Plan and Achievement	Name of Activity			Block	v	illage	Activity Type	Action
 Add/View Physical Action Plan (as per DPR) 	Area brought under Afforestation	on / Agriculture / Pasture etc. :- To	otal	JAMUI	✓ Kakan	~	•	delete
Create Work-Id Status of Work-Id	Water Harvesting Structure (Ne	ew created) :- Ground Water rech	arge Structure	JAMUI	✓ Udaipur	~	·	delete
□ Add/View Physical Achievement	Save as Draft							
Add/View Physical Achievement		Draft List of Ac	tivities With	Temporary	Work Id			
Progress during Project implementation $\boldsymbol{\boldsymbol{<}}$	Temporary Work Id	Name of Activity		Block	Village	Activity	Туре	Action
Reports <	28568	Ground Water recharge Struct	ure	JAMUI	Udaipur			Delete
	28567	Total Afforestation		JAMUI	Kakan			Delete
	Forward To WCDC JAM	IUI(DI10198JE) t for reference purpose. It would h	> De deleted and N	lew Work-Id wo	uld be provided	after comple	etion of Work	by the SLNA.

Click on View Forwarded List of Work for viewing movement of forwarded Work Ids



9.5 Work Id (WCDC Level for Approval)

- Select project from dropdown menu and click Get Pending Work button
- Click on Forward/Rejection link under the action head
- Choose Action as Forward or Reject option
- Mandatorily put remarks if in case of rejection



Click on View Forwarded List of Work for viewing movement of forwarded Work Ids

Department of Land Resour Ministry of Rural Developme	Watershed Development Component-Pradhan Mantri Krishi Sinchayee Yojana 2.0 - MIS Department of Land Resources (भूमि संसाधन विभाग) (TESTING SITE) Department of Land Resources (भूमि संसाधन विभाग) (TESTING SITE) Digital India Ministry of Rural Development(यामीण विकास मंत्रालय) Government of India(भारत सरकार) Welcome, Jamul(WCDC Role) -													
 Physical Plan and Achievement Forward/Reject of Physical Plan Forward/Reject of Physical Achievement Forward/Reject of Work created 	Pending List Of Work		orwarded List of Asset		i by SLNA		V	Velcome, Jamui(WCDC)						
Reports	Projects: JAMUI-WDC - 5 /2021-2		Activity											
	Project JAMUI-WDC - 5 /2021- 22	Year 2021- 22	Temporary Work Id 28568	Name of Activity Ground Water recharge Structure	Block	Village Udaipur	Туре	Currently at SLNA(Bihar SLNA)						
	22	2021-	28567	Total Afforestation	IAMUI	Kakan		SLNA(Bihar						

9.6 Work Id (SLNA Level for Approval)

- Select District, project no. from dropdown menu and click Get Pending Work button
- Click on Complete/Rejection link under the action head
- Choose Action as Complete or Reject option
- Mandatorily put remarks if in case of rejection

ereite ant	Watershed Development Co Department of Land Resour Ministry of Rural Developm	rces (भूमि संसाध ent(बामीण विका	न विभाग)		ou want	WDC-PMI	XSY work(s) 28568,2		×			Digital Inc. Fower To Empo	lia mer
स्वत्यमाच जापरा	Government of India(भारत र	1 1 (b)(1)					y	es No				Welcome, Bihar S	LNA(SLNA
📕 State Profile an	nd Capacity Building <			s									
📰 Physical Plan a	and Achievement <		Work I	ict									
Complete/Reje	ct of Physical Plan		VVOIKL	list									
Complete/Reje	ct of Work created		District:										
	ct of Physical Achievement		JAMUI	JAMUI V JAMUI-WDC - 5 /2021-22 V Get Pending Work									
📰 Reports <	Complete/Reject of Physical Achievement			Project	Fin. Yr.	Temporary Work Id	Name of Activity	Block	Village	Activity Type	Remarks	Action	
				JAMUI- WDC - 5 /2021-22	2021- 22	28568	Ground Water recharge Structure	JAMUI	Udaipur	undefined		Complete Reject	
				JAMUI- WDC - 5 /2021-22	2021- 22	28567	Total Afforestation	JAMUI	Kakan	undefined		Complete Reject	
			Complete	Reject									

List of Work Ids already approved by SLNA

स्त्यमेव जयते	Watershed Development Department of Land Resc Ministry of Rural Develop Government of India(भार	ources (ment(य	भूमि संसाधन विभाग) ामीण विकास मंत्रालय)	Krishi Sin		ojana 2.0 - MIS <mark>'ESTING SITE)</mark>		ð	Digital India Power To Empower
< Physical F	ile and Capacity Building Plan and Achievement < Reject of Physical Plan		List Of Work List of Work	k already app Created	roved by SL	NA	wei	come, Bina	r SLNA(SLNA Role
_	Reject of Work created Reject of Physical	District: JAMU	1			Projects:			~
🔣 Reports <		S No.	Project Name	Fin-Year	Work-Id	Name of Activity	Block	Village	Activity Type
		1	JAMUI-WDC - 5 /2021-22	2021-22 2021-22	28606 28607	Ground Water recharge Structure Total Afforestation	JAMUI	Udaipur Kakan	

9.7 Status of Work Id

- Select project from the dropdown menu
- Select status as Ongoing/Complete/ForClosed from the menu
- Enter start date in case of ongoing project, complete date in case of status as complete and reason in case of ForClosed project status
- Select convergence as Yes/ No and click on submit button

ात्मंव जन्ते	Watershed Development Component-Pradhan Department of Land Resources (भूमि संसाधन विभ Ministry of Rural Development(यामीण विकास मंत्रा Government of India(भारत सरकार)	ग)	ri Krish				IS SITE)				Digital I	
											Welcome	e, PIA Jamui(PIA Role) 🔻
🖶 Add Initial Proje	ct Details 🗸	Proje	ects:									^
🖶 Base Line Survey	y <	JA	MUI-WD	C - 5 /2021-22				~				
🖶 Physical Plan ar	nd Achievement <											_
Add/View Physic	cal Action Plan (as per DPR)	s	Work-	Name of	Block	Village	Start Date	Status		Complete Date	Reason	Convergence with other
Create Work-Id		No.	. Id	Activity								Scheme/Program
Status of Work-	Id			Ground								
Add/View Physic	cal Achievement	1	28606	Water recharge	JAMUI	Udaipur	01-04-2022	O OnGoing	Complete ForClosed	01-08-2022		Yes 🗸
🕂 Progress during	Project implementation <			Structure								
🖶 Reports 🕻		2	28607	Total Afforestation	JAMUI	Kakan	01-05-2022	OnGoing	CompleteC ForClosed			(Yes V)
									Submit			

9.8 Add/View Physical Achievement

- Select project from the dropdown menu and click Get Activity button
- After clicking on get activity button, All related activities will show in tabular format
- Enter achievement of respected activity during mentioned duration and click on forward button

Reuhe and	Watershed Development Com Department of Land Resource Ministry of Rural Developmen Government of India(भारत सर	े es (भूमि संसाधन विभाग) nt(यामीण विकास मंत्रालय) Do you w	WDC-PMK			×			Digital India Four 16 Expose	i Jamui(PIA Role) -
📕 Add Initial Proj	ject Details 🗸				Ok Cancel	eveme	nt		Welcome, r iAt	
📕 Base Line Surv	rey <	Projects:								
📕 Physical Plan a	and Achievement <	JAMUI-WDC - 5 /2021-22			✓ Get Activity					
Add/View Phys	sical Action Plan (as per DPR)	Duration of Achievement: Star	t Date:01-04-2021	End Da	te:30-04-2021					
Create Work-Io	d									
Status of Work	k-Id							hievement		
Add/View Phys	sical Achievement	Name of Head	Name of Activity		Balanced target			Achieved till now in	Achievement during the above mentioned	
🔡 Progress durin	g Project implementation $\boldsymbol{<}$				upto previous year (A)	the year (B)	target (A+B)	the above mentioned financial year	the above mentioned period	
🔜 Reports <		1. Area brought under Afforestation / Agriculture / Pasture etc.	1.1. Total Afforestation	ha	0	1200	1200	0	200	
		2. Water Harvesting Structure (New created)	2.1. Ground Water recharge Structure	nos	0	10	10	0	0	
		3. Area brought under Protective Irrigation (Command area - New created WHS)	3.1. Farm ponds	ha	0	1250	1250	0	300	
		Forward	010198JE 🗸							

9.9 Physical Achievement (WCDC Level for Approval)

- Click on Approval/Rejection of Achievement link under the action head
- Choose Action as Approved or Reject from the dropdown
- Mandatorily put remarks if in case of rejection and click on submit button

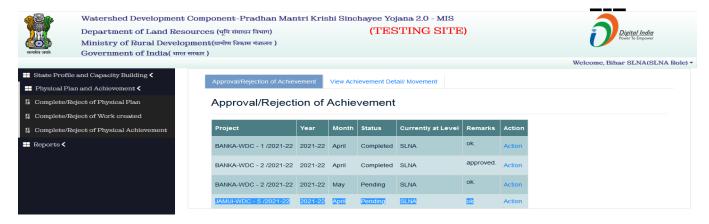
	Watershed Development Compone	t-Pradhan Mantri Krishi Sinchayee Yojana 2.0 - MIS	
	Department of Land Resources (#	ने संसाधन विभाग) (TESTING SITE)	Digital India
	Ministry of Rural Development(417		Power To Empower
सत्यमेव जयते	Government of India(भारत सरकार)		<u> </u>
			Welcome, Jamui(WCDC Role) -
🕂 Physical Plan	and Achievement <		
□ Forward/Reject	st of Physical Plan	Approval/Rejection of Achievement View Achievement Detail/ Movement	
	ct of Physical Achievement	Approval/Rejection of Achievement	
		Approvantejection of Achievement	
□ Forward/Reject	ot of Work created		
🔠 Reports <		Project Year Month Status Currently at Level Remarks Action	
		JAMUI-WDC - 5 /2021-22 2021-22 April Pending District Action	
	Watershed Development Compon	Approval/Rejection of Achievement ×	
TVIN T	Department of Land Resources (\$		Digital India
	Ministry of Rural Development(बा Government of India(भारत सरकार)	Action:-	Power to Engewer
RECEIPER STREET	Government or India(Hite Htelt)	Approved	Welcome, Jamui(WCDC Role) ~
Physical Plan	and Achievement <	Approved Reject	
Forward/Reje	ot of Physical Plan	OK.	
	ot of Physical Achievement		
	ct of Work created		
📰 Reports <		Close Submit	
	Watershed Development Con	ponent-Pra WDC-PMKSY ×	
	Department of Land Resour		Digital India
	Ministry of Rural Developme	t(ग्रामीण विकास Achievement data forwarded to SLNA for further	Power To Empower
सत्वमेव जवते	Government of India (भारत सरक) approval.	
			Welcome, Jamui(WCDC Role) -
📰 Physical Pla	an and Achievement <	Ок	
Forward/Re	ject of Physical Plan	Approval/Reje	
	ject of Physical Achievement	Approval/Dejection of Appiovement	
		Approval/Rejection of Achievement	
H Forward/Re	ject of Work created		
📰 Reports <		Project Year Month Status Currently at Level Remarks Action	n
		JAMUI-WDC - 5 /2021-22 2021-22 April Pending District Action	1

View Achievement Detail/Movement



9.10 Physical Achievement (SLNA Level for Approval)

- Click on Approval/Rejection of Achievement link under the action head
- Choose Action as Approved or Reject from the dropdown
- Mandatorily put remarks if in case of rejection and click on submit button

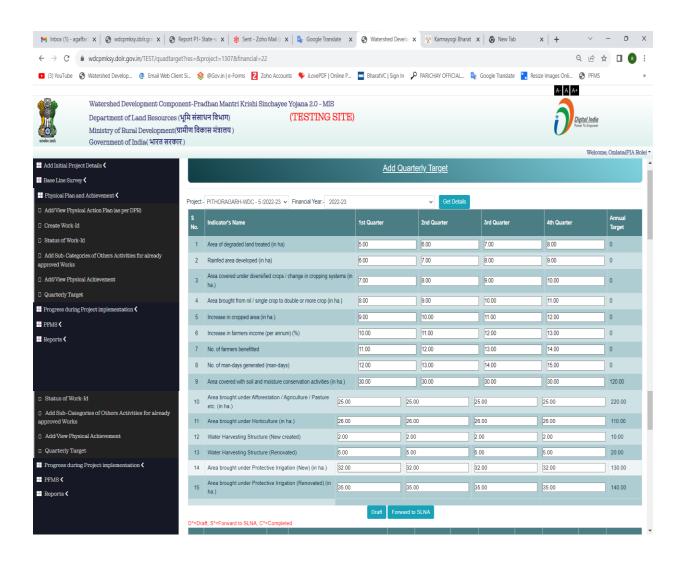


	Watershed Development		App	roval/R	ejectio	n of Achiev	rement		×	Digital India
	Ministry of Rural Develop	Acti	on:-							Power To Empower
सत्यमेव जवते	Government of India(भारत :	AI	pproved						~	Welcome, Bihar SLNA(SLNA R
🔡 State Profile	e and Capacity Building <	App Reje	proved ect							
📰 Physical Pla	an and Achievement <	Ap	proved.							
	eject of Physical Plan									
	eject of Work created									
	eject of Physical Achievement									
📰 Reports <								Close Submit		
			BANKA-WDC - 2 /2021-22	2021-22	April	Completed	SLNA	approved. Act	ion	
			BANKA-WDC - 2 /2021-22	2021-22	Мау	Pending	SLNA	ok. Act		
			JAMUI-WDC - 5 /2021-22	2021-22	April	Pending	SLNA	ok Act	ion	

	Watershed Development Com Department of Land Resource Ministry of Rural Developmen Government of India(शारत सर	् Des (भूमि संसाधन nt(ग्रामीण विकार Achieve		/DC-Pl		× nd completed.			
 Physical Plat Complete/Re 	and Capacity Building < n and Achievement < ject of Physical Plan ject of Work created	Approval/Rejection of Achiev				Ok tail/ Movement			Welcome, Bihar SLNA(SLNA Role) *
	ject of Physical Achievement	Project	Year	Month	Status	Currently at Level	Remarks	Action	
📰 Reports <		BANKA-WDC - 1 /2021-22	2021-22	April	Completed	SLNA	ok.	Action	
		BANKA-WDC - 2 /2021-22	2021-22	April	Completed	SLNA	approved.	Action	
		BANKA-WDC - 2 /2021-22	2021-22	Мау	Pending	SLNA	ok.		
		JAMUI-WDC - 5 /2021-22	2021-22	April	Completed	SLNA		Action	

9.11 Add Quarterly Target

- Select project and financial year from the dropdown menu and click Get details button
- · After that you will see the annual target of the indicator's
- Enter a quarterly target of Indicator's wise
- Fill in the physical annual targets / baseline survey quarterly targets, ensuring that the quarterly targets should not exceed the physical annual targets / baseline survey
- After filling the quarterly targets of the indicator's, save the data as draft
- After that check all quarterly targets data then click on Forward to SLNA button



View the quarterly targets Draft data

Base Line Survey <	D*=Dra	aft, S*=Forward to SLNA, C*	=Complet	led								
Physical Plan and Achievement <	s	Project	Fin	Indicator's Name	1st	1st Quarter	2nd	2nd Quarter	3rd	3rd Quarter	4th	4th Quarter
Add/View Physical Action Plan (as per DPR)	No.		Year		Quarter	Status	Quarter	Status	Quarter	Status	Quarter	Status
Create Work-Id	1	PITHORAGARH-WDC - 5 /2022-23	2022- 23	Increase in farmers income (per annum) (%)	10.00	c	11.00	С	12.00	с	13.00	С
Status of Work-Id		PITHORAGARH-WDC - 5	2022-									
Add Sub-Categories of Others Activities for already approved Works	2	/2022-23	23	No. of farmers benefitted	11.00	С	12.00	С	13.00	С	14.00	С
 Add/View Physical Achievement 	з	PITHORAGARH-WDC - 5 /2022-23	2022- 23	No. of man-days generated (man-days)	12.00	с	13.00	с	14.00	с	15.00	с
Add Initial Project Details <	4	PITHORAGARH-WDC - 5 /2022-23	2022- 23	Area brought from nil / single crop to double or more crop (in ha.)	8.00	D	9.00	D	10.00	D	11.00	D
Base Line Survey < Physical Plan and Achievement <	5	PITHORAGARH-WDC - 5 /2022-23	2022- 23	Increase in cropped area (in ha.)	9.00	D	10.00	D	11.00	D	12.00	D
Add/View Physical Action Plan (as per DPR)	6	PITHORAGARH-WDC - 5 /2022-23	2022- 23	Increase in farmers income (per annum) (%)	10.00	D	11.00	D	12.00	D	13.00	D
Status of Work-Id	7	PITHORAGARH-WDC - 5 /2022-23	2022- 23	No. of farmers benefitted	11.00	D	12.00	D	13.00	D	14.00	D
Add Sub-Categories of Others Activities for already pproved Works	8	PITHORAGARH-WDC - 5 /2022-23	2022- 23	No. of man-days generated (man-days)	12.00	D	13.00	D	14.00	D	15.00	D
Add/View Physical Achievement Quarterly Target	9	PITHORAGARH-WDC - 5 /2022-23	2022- 23	Area covered with soil and moisture conservation activities (in ha.)	30.00	D	30.00	D	30.00	D	30.00	D
Progress during Project implementation <	10	PITHORAGARH-WDC - 5 /2022-23	2022- 23	Area brought under Alforestation / Agriculture / Pasture etc. (in ha.)	25.00	D	25.00	D	25.00	D	25.00	D
Reports 〈	11	PITHORAGARH-WDC - 5 /2022-23	2022- 23	Area brought under Horticulture (in ha.)	26.00	D	26.00	D	26.00	D	26.00	D
	12	PITHORAGARH-WDC - 5 /2022-23	2022- 23	Water Harvesting Structure (New created)	2.00	D	2.00	D	2.00	D	2.00	D
PFMS < Reports <	13	PITHORAGARH-WDC - 5 /2022-23	2022- 23	Water Harvesting Structure (Renovated)	5.00	D	5.00	D	5.00	D	5.00	D
	14	PITHORAGARH-WDC - 5 /2022-23	2022- 23	Area brought under Protective Irrigation (New) (in ha.)	32.00	D	32.00	D	32.00	D	32.00	D
	15	PITHORAGARH-WDC - 5 /2022-23	2022- 23	Area brought under Protective Irrigation (Renovated) (in ha.)	35.00	D	35.00	D	35.00	D	35.00	D

View the Forwarded to SLNA process

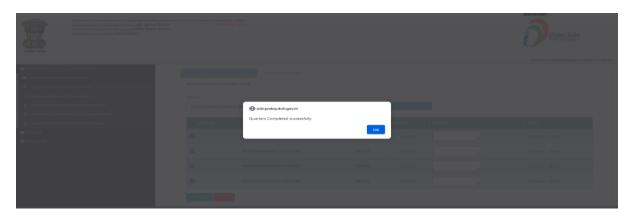
-	Watershed Develop @ Email Web Client				xsy.dolr.gov.in says ant to forward the records to SL	NA ?		CHAY OFF	ICIAL 🔤	Google Translate	e 🚬 Resiz	e Images Onli				
6	Department of Land Resources (भू Ministry of Rural Development(ग्रा Government of India(भारत सरकार	मीण विव				ок	Cance	Degital India								
			Ares brought under Affor	aetation / A	griculture / Pasture etc. (in ha.)	25.00		25.00		25.00		25.00	Welcom	e, Omlata(PIA Ro 100.00		
Add Initial Project D	etails <		Area brought under Hortig			25.00		26.00		26.00		26.00		110.00		
Base Line Survey 🔇		12				2000		20.00		2000		20.00		10.00		
Physical Plan and A			State of the second sec													
	ction Plan (as per DPR)	13				5.00		5.00		5.00		5.00		20.00		
Create Work-Id		14	Area brought under Prote			32.00		32.00		32.00		32.00		130.00		
	- Protocol Annalistic Protocol Annalistic	15	Area brought under Prote	ctive Irriga	tion (Renovated) (in ha.)	35.00		35.00		35.00		35.00		140.00		
Add Sub-Categories pproved Works	of Others Activities for already					Draft Forw	ward to SLNA									
Add/View Physical A	chievement		aft, S"=Forward to SLNA, C"	International In	ed							2.40				
Quarterly Target		S No.	Project	Fin Year	Indicator's Name		1st Quarter	1st Quarter Status	2nd Quarter	2nd Quarter Status	3rd Quarter	3rd Quarter Status	4th Quarter	4th Quarter Status		
	ect implementation <	1	PITHORAGARH-WDC - 5	2022-	Area of degraded land treated (in ha)	5.00	D	6.00	D	7.00	D	8.00	D		
Reports <		2	/2022-23 PITHORAGARH-WDC - 5		Rainfed area developed (in ha)		6.00	D	7.00	D	8.00	D	9.00	D		
		3	/2022-23 PITHORAGARH-WDC - 5		Area covered under diversified		7.00	D	8.00	D	9.00	D	10.00	D		
			/2022-23	23	in cropping systems (in ha.)											
Add Initial Project D	etails <															
Base Line Survey 🔇						<u>A</u>	dd Quarte	erly Target								
Physical Plan and A						Data Su	ccessfully	Forward to S	LNA.							
Add/view Physical A Create Work-Id	ction Plan (as per DPR)															
Status of Work-Id		Project	Select Project		✓ Financial Year:Select Financial Year:-	ancial Year		✓ Get	Details							
	of Others Activities for already	S No.	Indicator's Name			1st Quarter		2nd Quarter		3rd Quarter		4th Quarter		Annual Target		
Add/View Physical A	oblevement	1	Area of degraded land tre	ated (in ha	a)]		
Quarterly Target		2	Rainfed area developed (in ha)												
	ject implementation <	3		sified crop	s / change in cropping systems (in											
PFMS <			ha.)													
Reports <		4			o double or more crop (in ha.)											
		5	Increase in cropped area	(in ha.)												
		6	Increase in farmers incon	ne (per anr	num) (%)											

9.12 Quarterly Target (SLNA Level for Approval)

- Click on Approval/Rejection of Quarterly Target
- Choose project and click on Get pending works button
- After that you will see the quarterly target
- Complete/Reject the quarterly targets by clicking on the tick boxes in front of the projects
- In case of rejection of quarterly target, remarks will have to be entered compulsory

							A- A A+
Reality State	Watershed Development Component: Fundhan Marti Department of Land Resources (पुरि संगाप 9 मिशा) Ministry of Burni Development(सोपि विषय संगाय) Government of India(धारव सरकार)	Krishi Sinchayee Yojana 2.0 (TESTIN					Digital India Power To Empower
							Welcome, Uttarakhand SLNA(SI
State Profile and C	apacity Building <	Approval/Rejection of Qua	rterly Target View Quarterly Target				
Physical Plan and	Achievement <						
II Complete/Reject	of Physical Plan	Approval/Rejection of Quar	neny target				
Complete/Reject	of Work created	Project:					
Complete/Reject	of Physical Achievement	PITHORAGAR	H-WDC - 5 /2022-23	~	Get Pending Work		
Add Physical Act	ion Pian to Complete Project						
(III) Approval/Rejec	tion of Quarterly Target	Select All					Action
			PITHORAGARH-WDC - 5 /2022-23	2022-23	Quarter1		Complete Reject
Reports <		-				<i>M</i>	
			PITHORAGARH-WDC - 5 /2022-23	2022-23	Quarter2		Complete Reject
			PITHORAGARH-WDC - 5 /2022-23	2022-23	Guarter3		Complete Reject
		•	PITHORAGARH-WDC - 5/2022-23	2022-23	Quarter4		Complete Reject
		Complete Reject					
		Reject	•				

	Watershed Development Component, Praiflan Mantri Department of Land Besources (1) three for the second Ministry of Bural Development(1) (1) (1) Covernment of India MIG WORT)	Crishi fiinchayee Yojan CTRI	WDC-PMKSY Do you want to Complete all f					
Regits and	actty Building <			Yes	No		Welcome, Uttarakhand SLNA(SLN	
		Approval/Rejection of Quar	_					
		Project PITHORAGARI	H-WDC - 5 /2022-23					
	n Plan to Complete Project of Quarterly Target	Solect All	Project	Romarks	Action			
			PITHORAGARH-WDC - 5 /2022-23	2022-23			Complete Reject	
			PITHORAGARH-WDC - 5 /2022-23	2022-23				
			PITHORAGARH+WDC - 5 /2022-23 PITHORAGARH-WDC - 5 /2022-23	2022-23				
		Complete Reject	1					



10. Progress during Project Implementation (Module)

10.1 Updation of Plot-wise Details

- Select project from the dropdown menu
- Select village from the dropdown menu
- Chose Plot no. / Survey no. / Gata no. from the dropdown menu
- Your entered data will appear below
- Click on Delete/Edit button to update and delete the data
- For new entry, chosen season and select crop type from drop down menu and fill description and click on Add Crop Details button
- After that you will see newly added entry and you can also delete new entries, for this click on delete button and click on update button to add

Watershed Development Compo Department of Land Resources Ministry of Rural Development((भूमि सं पामीण (साधन विभाग)	ri Krishi Si	nchayee Yojana 2 (TEST		ITE)			ĺ	Digital	India
भेष जगते Government of India(आरत सरकार	()								w	/elcome, PIA	Jamui(PIA
Add Initial Project Details <	Inde	tion of Dist		telle							
ase Line Survey <	Jpda	tion of Plot	wise De	talis							
Add/View Physical Action Plan (as per	Projects:					Village:					
)	JAMUI	-WDC - 5 /2021-22			~	Agabara Barwa	ita				~
	Plot No./ Survey No. / Gata No.: Plot Area (in ha.):										
atus of Work-Id	10A				~	1000					
	rigation										
rogress during Project implementation <	Protect	ive Irrigation			~						
DOLOG C		Ownership		Owner Name		Classif	ication of	Land	No. of C	rop	
	Priva	te 🖌	REKLI			Cultivable Wa	asteland		 Multip 	le Crop	~
dd Initial Project Details <				م	dded Cr	op Detail					
ase Line Survey <	SI.	Season	Oren Tun	e Area(in ha)	Crop P	roduction per	Avg. Inc	ome per	Total Income	e (in Delete	Edit
'hysical Plan and Achievement <	No.	season	Сгор Тур	B Area(in na)	Hectar	e (in Quintal)	Quintal (in Rs.)		Rs.)	Delete	Ean
dd/View Physical Action Plan (as per)	1	Rabi	Horticulture	2 100	5		60		30000	Delete	edit
reate Work-Id	2	Kharif	Cereals	100	124		54		669600	Delete	edit
atus of Work-Id	3	Summer	Pulses	100	44.33		56.66		251173.78	Delete	edit
id/View Physical Achievement						_					
\circ ogress during Project implementation <					or Multi	ple Crop					
por us <	eason:										
	Selec	t			~						
	Rabi Kharif	-				Avg. Income	per				
	Summe Crop 1		I-A)	(col-B)		Quintal (in Rs.) (col-C)		Total Income (in Rs.) (col-A*col-B*col-C)		Action	
dd Telfela i Deolaat Doto lla 🖌		,,,,,,,,,,,,,,,,,,,,,,,,,,,,,,,,,,,,,,,		(00.2)		(00.0)		(0001000			
d Initial Project Details < se Line Survey <		CropAr	ea (in ha)	Crop production per (in Quintal)	Hectare	Avg. Income Quintal (in I		Total Inco	me (in Rs.)		
se Line Survey \ ysical Plan and Achievement <	Crop 1		ea (in na) el-A)	(in Guintar) (col-B)		(col-C)			ol-B*col-C)	Action	
d/View Physical Action Plan (as per	Sel	• •								Add Crop	Detail
eate Work-Id				A.	Id New C	rop Detail					
stus of Work-Id	_					op betan			T-4-11		
d/View Physical Achievement				Crop Area (in		roduction per		Income per	r I	ncome (in Rs.)	
- ogress during Project implementation <	Se	ason C	rop Type	ha) (col-A)		e (in Quintal) (col-B)		tal (in Rs.) (col-C)		col-B*col- C)	Action
ports <	Rabi		seeds	10	12.33		22.99		2834.6		delete
	Update										

10.2 Add details of Ground Water Table

- Select project from the dropdown menu and Chose At the time of During Project select Financial Year and fill ground water during project data
- Decimal (.) is allowed in only four fields.(pre-monsoon, post-monsoon, pH and Fluoride)
- Click save button for save Ground Water During project data
- User can also delete wrongly added GWT data by clicking on delete button
- After checking the data click on complete button.

	Watershed Development Component-		ishi Sinchaye												
	Department of Land Resources (भूमि स	and the second se													
स्थित का संस्थित का संस्थान का संस संस्थान का संस्थान का स	Ministry of Rural Development(ग्रामीण Government of India(भारत सरकार)	विकास मत्रालय)													
													Welcome, Na	aveen Agraw	wal(PIA Ro
Add Initial Project	:t Details 🕻					٨	dd Donf	th of Grour	u untor						
Base Line Survey	د ا					A	a Debi		iu water						
Physical Plan and	l Achievement 🕻														
H Progress during I	Project implementation <														
Updation of Plot	wise Details	Projec	t:- DATIA-	WDC - 2 /20	021-22 🗸	At the time of:-	During Pr	roject	✓ Financia	al Year 202	2-23		~		
Add details of Ad	iditional Parameter of Outcome														
Add Details of G	Fround Water Table	Depth of Ground	Water (in meter)	\				Water (Quality (except pH :	are in mo/l)					
Add Details of Ne	ewly Created SHGs			·											
Add Details of Us	ser Groups	Pre-Monsoon	Post-Monsoo	n	pH T	otal Alkalinity	Total Hard	ness Ca	lcium C	hloride	Nitrat	e	Total Dissolved	Fluorid	de
Add Details of Ne	ewly FPO Created	15.33	14.66	13.8	38	9	8	7	6		5		4	4.56	
Add details of EP	As / Livelihood Activities / Production														
System		Save	•												
PFMS 🔇															1
🕂 Reports 🕻				Period		round Water (in neter)			Water Quality (except pH are			1 mg/l)			
			ne	Period	Pre-Monsoon	Post-Monsoon	рH	Total Alkalinity	Total Hardness	Calcium	Chloride	Nitrate	Total Dissolved	Fluoride	- Action
		DATIA-WDC - 2 /2021-22		2022- 23	15.33	14.66	13.88	9	8	7	6	5	4	4.56	Delete Complet

10.3 Add details of additional Parameter of Outcome

- Select project from the dropdown menu
- Select month from the dropdown menu
- Select the financial year from the dropdown menu and click on submit button to fill the data for the selected month
- After filling the data of all the fields, click on Save as Draft button and save the data
- After checking the Save as Draft data, completed the data by clicking on Complete button

				A- A A+	
सन्यमेव जयते	Watershed Development Composers: Pradhan Matte Department of Land Resources (पुरि संराधन विषण) Ministry of Real Development(प्रसिष्ठ किशन वेशवस) Government of India WRI सरकार)	i Krishi Sinol	New Yorks 20 - MB (TRISTING STTD	ð.	i <u>gital India</u> eer To Empower
					Welcome, Omlata(PIA Role) *
Add Initial Project Detail	s ∢	Proje			-
🔲 Base Line Survey 🕻		P	ITHORAGARH-WDC - 5 /2022-2 V Month - April	✓ Financial Year- 2022-23 ✓ Submit	
Physical Plan and Achiev	ement <				
Progress during Project	implementation <	1.	Area of Degraded Land Covered / Rainfed Developed (in ha):	10	34.00
E Updation of Plot wise De	talls	2.	No. of Mandays generated (in mandays)	30	
Add Details of Ground V	later Table	з.	No. of Farmers benefitted		
Add details of Addition	al Parameter of Outcome		i. SC	5	
 Add Details of Newly Creater 	nated SHGs		II. ST	6	
Add Details of User Gro	uba		II. Others		
Add Details of Newly FP	0 Created				
0 Add details of EPAs / Liv	elihood Activities / Production System		Female (Out of i+ II+ III)	9	
Create Work-Id (EPAs / I	Irellhood / Production System)		Small Farmers (Out of i+ ii+ iii)	5	
PPMS <			Marginal Farmers (Out of i+ ii+ iii)	6	
🔲 Reports 🕻			Landless (Out of i+ ii+ iii)	4	
			BPL (Out of i+ ii+ iii)	5	
			Save as Draft Complete		

view the data saved as draft in the screen below

3) YouTube Watershed Develop Email Web Client			wdcpmksy.dolr.gov.in says Are you sure to wants to Save this Record ?	OX Cancel	HAY OFFICIAL 🧤 Google Translate		rital India rr To Empower	
							Welcome, Omlata(PIA Role) *	
Add Initial Project Details < Base Line Survey <	Projec	t:- THORAGARH-WDC -	5 /2022-2 V Month :- April	~ F	inancial Year:- 2022-23	Submit		
Physical Plan and Achievement								
Progress during Project implementation <	1.	Area of Degraded Land Cover	red / Rainfed Developed (in ha):	10			34.00	
Updation of Plot wise Details	2.	No. of Mandays generated (in	mandays)	30				
Add Details of Ground Water Table	3.	No. of Farmers benefitted						
Add details of Additional Parameter of Outcome		L SC		5				
Add Details of Newly Created SHGs		ii. st		6				
Add Details of User Groups		iii, Others		7				
Add Details of Newly FPO Created								
Add details of EPAs / Livelihood Activities / Production System		Female (Out of i+ ii+ iii)						
Create Work-Id (EPAs / Livelihood / Production System)		Small Farmers (Out of i+ ii+ ii		5				
PPMS < Reports <		Marginal Farmers (Out of i+ ii	(+ 111)	6				
		Landless (Out of i+ ii+ iii)		4	4			
		BPL (Out of i+ ii+ iii)		5				
		Save a	s Draft Complete					

1	Watershed Development Component-Practiner Mar Department of Land Resources (पुत्रि संसाधन विभाग) Ministry of Neural Development/URIN विकास संसाधप Government of India(MTRT REPT)		WDO-PARTY Data Interfed Recently		Digital India
etoquita arak araka Add Initial Project Deta Base Line Burvey €	aŭs (Project - PITHORAGARH-W	/DC - 5 /2022-2 - Martin - April	ranova Vezo. 2022-23	Webcrose, Cantanta/FA Robert
 Physical Plan and Achie Progress during Proje 		1. Area of Degraded Lar	id Covered / Rainfed Developed (in ha);	10	34.00
Updation of Plot wise: Add Details of Ground		2. No. of Mandays gener 3. No. of Farmers benefi		30	
Add details of Additio Add Details of Newly 0		L SC		6	
Add Details of User G Add Details of Newly F		iii. Others			
		Female (Out of i+ ii+ ii Small Farmers (Out of	(+ ii+ iii)	5	
■ PPMS < ■ Reports <		Marginal Farmers (Ou Landless (Out of i+ ii+		6	
		BPL (Out of i+ ii+ ii)	Save as Draft Compile	B	

View the completed data in the screen below

Watershed Development Component-Prathan Max Department of Land Resources of the HHTM Plant Ministry of Runal Development (The HHTM Plant Government of Indiat WHTM (THE THE)	Are y tri Krishi Sinobayee Yojana 2.0 - MIS (TERTING BITID	omksy.dolr.gov.in says ou sure to wants to Complete this Record ?		2HAY OFFICIAL 🧤 Google Translate		Digital India
				,		ower To Empower
सत्यमेव जयते						Welcomo, Omlata(PIA Role) =
Add Initial Project Details <	Project :-	April	- Finar	2000 00	✓ Submit	^
Base Line Survey 4	PITHORAGARH-WDC - 5 /20	22-2 V April	• Finar	scial Years- 2022-23	Sateria	
Physical Plan and Achievement <						
Progress during Project implementation <	1. Area of Degraded Land Covered / Ra		10.0000			34.00
Updation of Piot wise Details	2. No. of Mandays generated (in manda	•)	30			
Add Details of Ground Water Table Add details of Additional Parameter of Outcome	3. No. of Farmers benefitted					
Add details of Additional Parameter of Outcome Add Details of Newly Created SHGs	i. sc		5			
Add Details of Very Created Stross	II. ST		6			
Add Details of Newly PPO Created	iii. Others		7			
Add details of EPAs / Livelihood Activities / Production System	Female (Out of i+ ii+ iii)		9			
Create Work-Id (EPAn / Livelibood / Production System)	Small Farmers (Out of i+ ii+ iii)		5			
■ PFM8 <	Marginal Farmers (Out of i+ ii+ iii)		6			
■ Reports <	Landless (Out of i+ ii+ iii)		4			
	BPL (Out of i+ ii+ iii)		5			
	Save as Draft	Constant				-
Watershed Development Component-Pradhan Mar	stri Krishi Sinchavee Yoiana 2.0 - MIS					
Department of Land Resources (भूमि संसाधन विभाग) Ministry of Rural Development(पानीण विकास मंत्रासप	stri Krishi Sinchayee Yojana 2.0 - MIB (TROTING STIR) ()	WDC-PMRRY			3	
Watershald Development Component-Fraction Mar Dependent Component-Fraction Mar Maintery of Rural Development(MMM Reve Marey Government of India, MRM REVE)	stri Krishi Sinchayee Yejana 2.0 - MIS (TEOTING OTTE))	WDC-PMKBY Data completed fluccessfully!			3	Digital India over 16 Engover
Department of Land Resources (भूमि संसाधन विभाग) Ministry of Rural Development(पानीण विकास मंत्रासप	ntri Krishla Sinchayee Yogana 2.0 - M18 CTERTING RTTRO ()				3	Digital India ower To Empower
Department of Land Resources (भूमि संसाधन विभाग) Ministry of Rural Development(पानीण विकास मंत्रासप	nri Krisli Biochayee Yogooo 2.0 - M38 (TRATINO ATTRO)				3	ower To Empower
Review and	(TRUTTING ATTR)				3	Digital India comer la Empower Welcome, Ominina (PLA Robert -
Department of Land Resources (भूमि संसाधन विभाग) Ministry of Rural Development(पानीण विकास मंत्रासप	Int Kristel Rookupev Vigane 3.5 - 3.60 CONTINUE ATTER 1 Project PTTHORAGARI+-WDC - 5 - 25	Data completed Ruccessfully!	OK.		3	ower To Empower
Reserve of Land Reserve of Lan	CTRETENS ATTRE	Data completed Ruccessfully!	OK.	Next Yee: 2022-23	3	ower To Empower
Additional Project Denaits	CTRETENS ATTRE	Data coupleted flucount-tily 22-2 v Month : April	OK.	New Yeer- 2022-23	3	ower To Empower
Add Instail Project Entails C Add Instail Project Entails C Project Disa di Addressent C Project Disa di Addressent C	Project : PTHORAGARH-WDC - 5 /20 K. Area of Degraded Land Covered I Ra	Data completed Bacomshifty 22-2 v Month - April April April	Ck V Finar	nar Wer: 2022-23	3	wier fo Empower Weiscome, Caulate/PEA Boles •
Add Instal Project Enroll Allowed Sectors Add Instal Provide Sectors Add Instal	Popert > PTHORAGARH-WDC - 5 /20	Data completed Bacomshifty 22-2 v Month - April April April	✓ Finar 10.0000	wai fwa: 2022-23	3	wier fo Empower Weiscome, Caulate/PEA Boles •
Add Instal Project Install Add Install Project Add Install Project Install Prof Control Install	Project :- PTHORAGARH-WDC - 5./20 4. Area of Departed Land Covered - Re 2. No. of Mantey generated (n manta	Data completed Bacomshifty 22-2 v Month - April April April	✓ Finar 10.0000	east West: 2022-23	3	wier fo Empower Weiscome, Caulate/PEA Boles •
Add Instant Project Instants (Add Instant Project Instants (Project Instants	Project - PTHORAGARH-WDC - 5 /20 L. Area al Deguised Land Covered. Re 2. No. of Mandays generated (in manda 3. No. of Farmers benefitied	Data completed Bacomshifty 22-2 v Month - April April April	✓ Finar 10.0000	2022-23	3	wier fo Empower Weiscome, Caulate/PEA Boles •
Add brital Project forsion () Programming of a data Broadways () Add data Broadways () Add data Broadways ()	Project	Data completed Bacomshifty 22-2 v Month - April April April	✓ Finar 10.0000	2022-23	3	wier fo Empower Weiscome, Caulate/PEA Boles •
Add Dealer of Deer Streemen dealer of the set	Project PTHORAGARH-WDC - 5 /20 K. Area of Departed Land Coverd 1 Ru 2. No. of Mandary generated (in minita 3. No. of Amatery benefitted 6. SC 16. ST 10. Others	Data completed Bacomshifty 22-2 v Month - April April April	✓ Finar 10.0000	2022-23	3	wier fo Empower Weiscome, Caulate/PEA Boles •
	Propert PTHORAGARH-WDC - 5 /20 PTHORAGARH-WDC - 5 /20 1. Area of Depasted Land Coverd Re 2. No, of Amonge generated (on monte 3. No, of Permete Section 4. ST 4. ST 4. ST 4. ST 4. ST	Data completed Bacomshifty 22-2 v Month - April April April	✓ Finar 10.0000	2022-23	3	wier fo Empower Weiscome, Caulate/PEA Boles •
	Project - Project - PTHORAGARH-WDC - 5 /20 4. Area of Degusted Land Covered Re 2. No. of Parmers benefitted 3. No. of Parmers benefitted 4. SC 6. ST 7. Colters Familie (Data of is is ni) 5. Smith Farmers (Cost of is is ni)	Data completed Bacomshifty 22-2 v Month - April April April	✓ Finar 10.0000	Keel Yee: 2022-23	3	wier fo Empower Weiscome, Caulate/PEA Boles •
Program Antiong Project Testa (Methods and Street St	Project PTH ORAGARH-WDC - 5./20 PTH ORAGARH-WDC - 5./20	Data completed Bacomshifty 22-2 v Manth - April April April	✓ Finar 10.0000	ear Wes: 2022-23	3	wier fo Empower Weiscome, Caulate/PEA Boles •
	Project :: PTHORAGARH-WDC - 5.720 PTHORAGARH-WDC - 5.720 1. Area of Departed Land Covered 10a 2. No. of Manday generated (an analysis) 3. No. of Areas basetted 4. SC 4. ST 4. ST 4. ST 4. St 5. S	Data completed Bacomshifty 22-2 v Manth - April April April	✓ Finar 10.0000	2022-23	3	wier fo Empower Weiscome, Caulate/PEA Boles •
Program Antiong Project Testa (Methods and Street St	Project PTH ORAGARH-WDC - 5./20 PTH ORAGARH-WDC - 5./20	Data completed Bacomshifty 22-2 v Manth - April April April	✓ Finar 10.0000		3	wier fo Empower Weiscome, Caulate/PEA Boles •

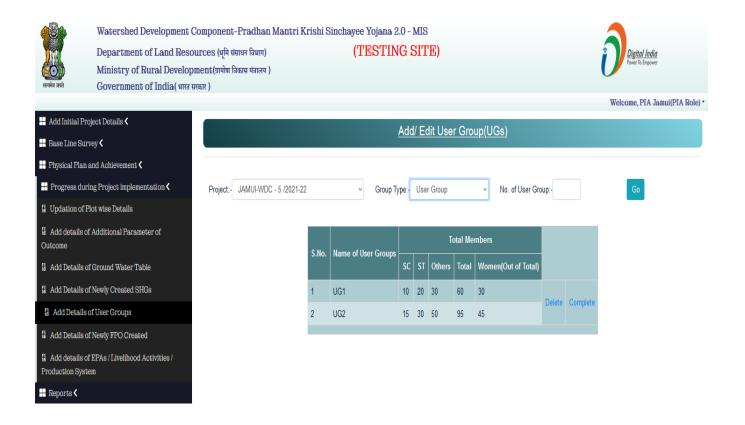
10.4 Add Newly Created Self Help Group (SHGs)

- Select project from the dropdown menu
- Chose Group type, enter no. of Newly Created SHG and click on Go button
- Fill SHG description data then clicking on save as draft button
- User can also delete wrongly added Newly SHG data by clicking on delete button
- After checking the data click on complete button

Redet Self	Watershed Development Component-Pradha Department of Land Resources (भूमे संजय Ministry of Rural Development(उल्ले फिल संजय Covernment of India(सार सन्तर)		tri Krishi Sinchayee Yojana 2.0 - MIS (TESTING SITE)																					
Add Initial Project Deta	ils (-		-					Add/ E	dit Nev	wly Created Self H	Help G	roup(SHGs)									
Base Line Survey 🤇		_													'									
Physical Plan and Achie																								
Progress during Project		Project	E- JAMUI-V	IDC - 5/2021-22				×	Group	Type:- Newly	Created S	HG		v	No. of Nev	ily Created	SHG:- 2		1		Go			
Add details of Addition															Total Mer	mbers			No. o SHG				Avg.	
Add Details of Ground V		S.No.	Name (of SHG		Department	/ Scheme			Date of registri	tion	Amount of Revolving Fund (in Rs.)						Core Activity	membe havin		t & Credit (Y/N)	Avg. turnover	Income Per	Whether Fedrated
Add Details of Newly Cr	reated SHGs														Others	Total	Women(Out of Total)		PM Bir Yojan	na		of \$HG	Annum	
Add Details of User Gro	pups								1															
Add Details of Newly FF	PO Created	1	SHG1	_	DOKD- De	endayal Antyodaya Yojar	18- NRLM	v		2-02-2022		550	10	13	19	42	18	Livestock v	50	Yes	Ÿ	90	39	Yes
Add details of RPAs / Li	ivelihood Activities / Production System	2	SHG2		Deptt of Fis	herles - FFDA		v	0	4-05-2022		654	12	15	20	47	25	Others 🔻	70	No	v			
Reports <				Reset		5	Save as Draft																	
Add details of A	Additional Parameter of Outcome						Amount of			Total I	lemhe	ire			No. of	SHG				Avq.				
Add Details of (Ground Water Table		Name	Departm	nent/	Date of	Revolving			1			Cor		memt		Thrift &	Avg.	1	ncome	Whet	ther		
		S.No.	of SHG	Schen	ne	registration	Fund (in			Others	T -4-1	Women(Out	Activ	ty	having) PM	Credit (Y/N)	turnove of SHG		Per	Fedra	ated		
Add Details of	Newly Created SHGs		ano				Rs.)	30	51	Uthers	Total	of Total)			Bima Ye	ojana	(1/10)	UI SHE	' /	Annum				
Add Details of U	User Groups			DoRD-																				
Add Details of ?	Newly FPO Created	1	SHG1	Deendayal		Feb 2, 2022	550	10	13	10	42	18	Livesto	ick 5	:0		Yes	90	99		Yes			
		1	SHOT	Antyodaya	1	1002,2022	550	10	10	10	72	10	Lincoll	ion d	10		163	50			103			
	3PAs / Livelihood Activities / Production			Yojana- NR	RLM																	[Jelete	Complete
System				Deptt of																				
Reports 🗸		2	SHG2	Fisheries -	FFDA	May 4, 2022	654	12	15	20	47	25	Others	7	0		No				No			

10.5 Add User Group (UGs)

- Select project from the dropdown menu
- Chose Group type, enter no. of User Group and click on Go button
- Fill user group description data and choose action
- User can also delete wrongly added UGs data by clicking on delete button
- After checking the data click on complete button



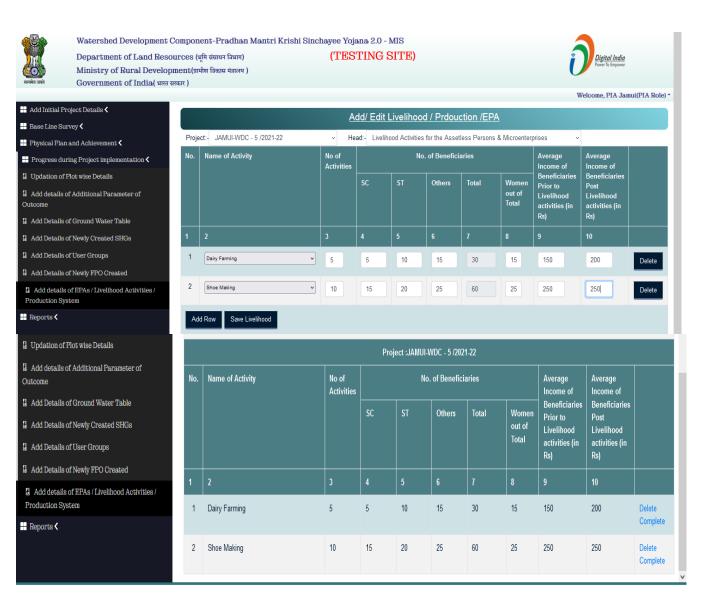
10.6 Add Newly Created Farmer Producer Organization (FPOs)

- Select project from the dropdown menu
- Chose Group type, enter no. of Newly created FPO and click on Go button
- Fill FPO description data then clicking on save as draft button
- User can also delete wrongly added Newly FPO data by clicking on delete button
- After checking the data click on Lock data button

	Department of Land Resource		Pradhan Mantri Kri छन विभाग)		(TESTIN							Digital Indi	
	Ministry of Rural Developmen	ь (ग्रामीण विव			(<i>c.</i> ,					U	Power To Empower	2 7
सल्पमेव जवते	Government of India(भारत सरकार)											Welcome,	PIA Jamui(PIA R
Add Initial Proj	ject Details 🗸						_	_				,	
Base Line Surv	rey <				Add/	<u>Edit Newly Cre</u>	ated Far	mer Pro	ducer Organization(F	POs)			
Physical Plan a	and Achievement 🕻												
Progress durir	ng Project implementation <												
Updation of Pl	lot wise Details	Projec	:- JAMUI-WDC - 5 /2021-2	2 v	Group Type:	Newly created FPO		v No. of	f Newly created FPO:- 2] [Go		
Add details of	Additional Parameter of Outcome			Der	oartment/ Orgai	nisation/		Date	e of No. of members of		Avg. ti	urnover of	No of Farmer
Add Details of	Ground Water Table	S.No.	Name of FPO		Scheme	Regis	tration No.	Regist		Core Activi)(in rs.)	associated with FPO
Add Details of	Newly Created SHGs				ala at	J –				Select Options			
Add Details of	User Groups	1			elect					Select Options	·		
Add Details o	of Newly FPO Created					Save as Draft							
Base Line Surv	zey <						Dra	ft Data					
Physical Plan a	and Achievement 🕻										Avg.		
Progress durir	ng Project implementation <	S No.	Name of FPOs	Dept. /Org.	Registration	Date of Registratio		No. of members	Core Activity		turnover	No of Farme	
Updation of Pl	lot wise Details	5 110.		/Scheme.	No.	but of Registratio		of FPO			of FPO(in rs.)	Associated	with FPO
Add details of	Additional Parameter of Outcome			Death of									
Add Details of	Ground Water Table	1	FP01	Deptt of Agriculture	5	Jul 1, 2022		10	Supply of Seed, Marketing		100	15	
Add Details of	Newly Created SHGs			Deptt of									
Add Details of	User Groups	2	FP02	Rural Development	6	Aug 1, 2022	:	20	Supply of Fertilizer, Pesticides		150	25	
Add Details o	of Newly FPO Created					Delete L	.ock_Data						
Add details of	'EPAs / Livelihood Activities / Production]	
/stem							Liet	of Lock Da	ta				
Reports <													
		s	Name of FPOs	Dept.	Registration	Date of		mbers of F	PO Core Activity		Avg. turne		Farmer

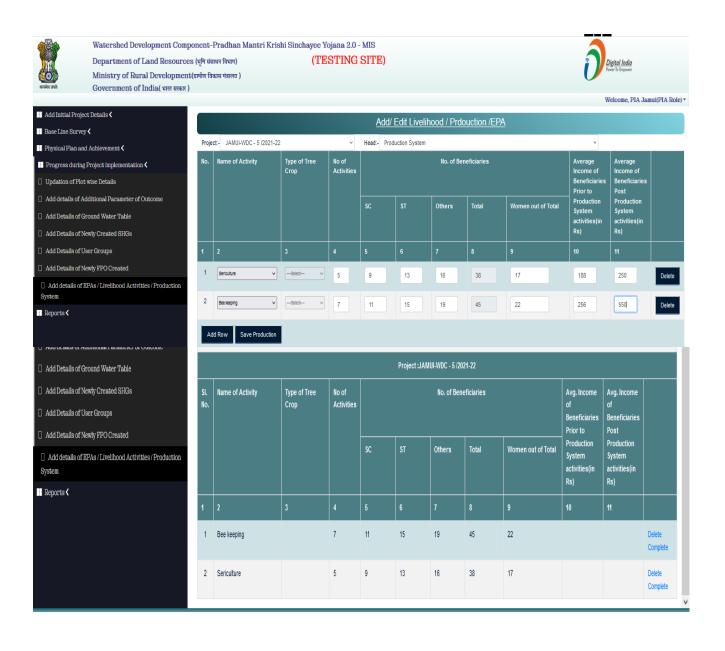
10.7 Add Livelihood Activities

- Select project and Chose Head from the dropdown menu
- Select Name of activity data and fill head description data
- If add some extra activities then select add row button
- Click save button for save Livelihood data
- User can also delete wrongly added Livelihood data by clicking on delete button
- After checking the data click on Complete button



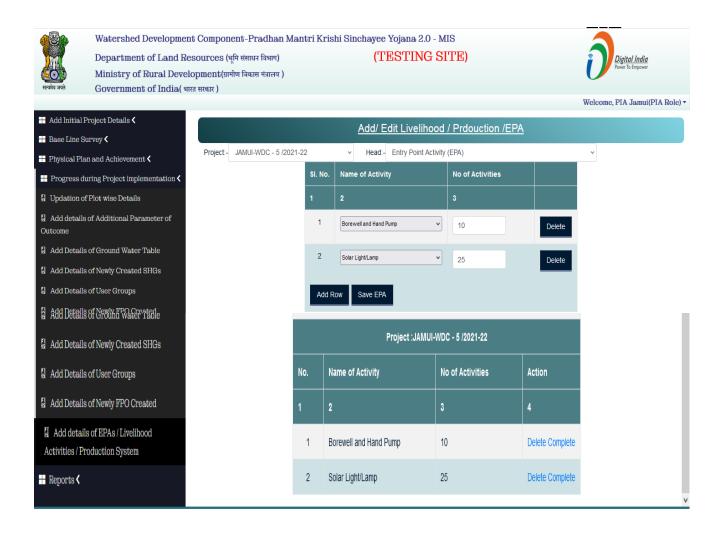
10.8 Add Production System

- Select project and Chose Head from the dropdown menu
- Select Name of activity data and fill head description data
- If add some extra activities then select add row button
- Click save button for save Production data
- User can also delete wrongly added Production data by clicking on delete button
- After checking the data click on Complete button



10.9 Add Entry Point Activities (EPA)

- Select project and Chose Head from the dropdown menu
- Select Name of activity and fill head description data
- If add some extra activities then select add row button
- Click save button for save EPA data
- User can also delete wrongly added EPA data by clicking on delete button
- After checking the data click on Complete button



10.10 Create Work-Id (Entry Point Activities (EPA)

- Select project and Chose Head from the dropdown menu
- Create work by clicking on the work create link
- Chose your block and village in front of the activity shown.
- If you want to add some additional create work, click on the create work link again
- Click save as draft button for save activities
- If any wrong work-id is created, then delete it as work-ids cannot be deleted after the approval process
- After checking the work-ids details click on Complete button

Watershed Development Co Department of Land Resour Ministry of Rural Development Government of India(भारत स	rces (भूमि संसाधन वि ent(ग्रामीण विकास मं	वेभाग)									
							Welcome, Naveen Agrawal(PIA Ro				
🕂 Add Initial Project Details <	Create Wo	rk-Id (EPAs/Live	ihood Ac	tivities/ Pr	oductio	n System)					
Base Line Survey <	Projects:			Hea	d.						
Physical Plan and Achievement <	DATIA-WDC - 1	(2021.22				tivity (EPAs)	~				
Progress during Project implementation	DAILA-WDC - T	1202 1-22					-				
Updation of Plot wise Details				List of Activ	ities						
Add details of Additional Parameter of Outcome		Name of Activity		No. of Activitie	5	Work Created	Action				
Add Details of Ground Water Table	Borewell and Han	d Pump	11			2	create work				
 Add Details of Newly Created SHGs 											
Add Details of User Groups		Activities Mapping With Block and Village									
Add Details of Newly FPO Created	Name of Activity		Block			Village	Action				
Add details of EPAs / Livelihood Activities / Production System	Borewell and Han	id Pump	TOSHAM	~	Laxman	pura (40)	✓ delete				
Create Work-Id (EPAs / Livelihood /	Borewell and Han	id Pump	BHANDER	~	Bisal Pu	ira	✓ delete				
 Add details of Additional Parameter of Outcome 	Save as Draft										
Add Details of Ground Water Table			Dura (table)	4 - 6 4 - 41 - 141 -							
Add Details of Newly Created SHGs			Draft Lis	t of Activitie							
Add Details of User Groups	Work-Id	Name of Activity		Block		Village	Action				
Add Details of Newly FPO Created	4	Borewell and Hand Pump		TOSH	AM	Laxmanpura (40)	Delete				
Add details of EPAs / Livelihood Activities / Production System	5	Borewell and Hand Pump		BHAN	DER	Bisal Pura	Delete				
 Create Work-Id (EPAs / Livelihood / Production System) 	Complete										

10.11 Create Work-Id (Livelihood Activities)

- Select project and Chose Head from the dropdown menu
- Create work by clicking on the work create link
- Chose your block and village in front of the activity shown.
- If you want to add some additional create work, click on the create work link again
- Click save as draft button for save activities
- If any wrong work-id is created, then delete it as work-ids cannot be deleted after the approval process
- After checking the work-ids details click on Complete button

Watershed Developmen Department of Land Re Ministry of Rural Devel Government of India()	sources (भूमि संसाधन विध opment(ग्रामीण विकास मंत्र	भाग)	0 0	.0 - MIS ING SITE)			ĺ	Digital India Power To Empower
Add Initial Project Details 🖌	Create Wor	k-Id (EPAs/Liv	elibood Activ	/ities/ Produ	ction Svs		Welcome	, Naveen Agrawal(PIA
Base Line Survey					ouon oye			
Physical Plan and Achievement <	Projects:			Head:				
Progress during Project implementation	DATIA-WDC - 1 /2	2021-22		✓ Liveliho	od Activities			~
Updation of Plot wise Details			L	ist of Activities				
Add details of Additional Parameter of	Name o	of Activity	No. of Act	tivities	Work	Created	Action	
itcome	Dairy Farming		11			2	create w	vork
Add Details of Ground Water Table								
Add Details of Newly Created SHGs			Activities Ma	oping With Bloc	k and Villag	e		
Add Details of User Groups	Name of Activity		Block			Village		Action
Add Details of Newly FPO Created						8-		
Add details of EPAs / Livelihood ivities / Production System	Dairy Farming		BHANDER	~	Kyolari		~	delete
Create Work-Id (EPAs / Livelihood /	Dairy Farming		BHANDER	~	Bisal Pura	I	Ý	delete
Add details of Additional Parameter of utcome	Save as Draft							
Add Details of Ground Water Table			Draft List	of Activities W	th Work Id			
Add Details of Newly Created SHGs	Work-Id			Block		_		Action
Add Details of User Groups	Work-Id	Name of Activit	y			Village		
Add Details of Newly FPO Created	1	Dairy Farming		BHANDER		Kyolari		Delete
Add details of EPAs / Livelihood tivities / Production System	2	Dairy Farming		BHANDER		Bisal Pura		Delete
Create Work-Id (EPAs / Livelihood / oduction System)	Complete							

10.12 Create Work-Id (Production System)

- Select project and Chose Head from the dropdown menu
- Create work by clicking on the work create link
- Chose your block and village in front of the activity shown.
- If you want to add some additional create work, click on the create work link again
- Click save as draft button for save activities
- If any wrong work-id is created, then delete it as work-ids cannot be deleted after the approval process
- After checking the work-ids details click on Complete button

Watershed Development Component-Pradhan Mantri Krishi Sinchayee Yojana 2.0 - MIS Department of Land Resources (भूमि संसाधन विभाग) (TESTING SITE) Digital India Ministry of Rural Development(यामीण विकास मंत्रालय) (TESTING SITE) Government of India(भारत सरकार) Welcome, Naveen Agrawal(PIA Role) *											
Η Add Initial Project Details 🕻		Create Work	-Id (EPA	s/Liveliho	od Activities	/ Produ	uction System)	Welcome, N	laveen Agrawal(PIA Ro		
∺ Base Line Survey <		Projects:				Head:					
Physical Plan and Achievement <		DATIA-WDC - 1 /20	21-22		~		tion System		~		
Progress during Project implemen	tation						,				
Updation of Plot wise Details					List of	Activitie	<u>s</u>				
Add details of Additional Paramet	erof	Name of	Activity		No. of Activities		Work Created	Action			
Outcome		Fruiticulture		2			2	create wo	rk		
 Add Details of Ground Water Tabl Add Details of Newly Created SHG 											
 Add Details of Newly Created SHC Add Details of User Groups 	13			Acti	vities Mapping	With Blog	<u>ck and Village</u>				
 Add Details of Newly FPO Created 		Name of Activity		Block			Village		Action		
 Add details of EPAs / Livelihood Activities / Production System 		Fruiticulture		TOSHAM	~	Dang K	hurd(29)	Ý	delete		
Create Work-Id (EPAs / Livelihoo	a /	Fruiticulture		BHANDER	~	Kyolari		~	delete		
 Add details of Additional Parame Outcome 	eter of	Save as Draft									
 Add Details of Ground Water Tai Add Details of Newly Created SH 					Draft List of Act	ivities W	ith Work Id				
 Add Details of User Groups 		Work-Id	Name of Ac	ctivity	Block		Village		Action		
□ Add Details of Newly FPO Create	d	1	Fruiticulture		TOSHA	M	Dang Khurd(29)		Delete		
 Add details of EPAs / Livelihood Activities / Production System 		2	Fruiticulture		BHAND	DER	Kyolari		Delete		
Create Work-Id (EPAs / Liveliho Production System)	od /	Complete									

10.13 View the forwarded procedure of EPA/Livelihood/Production System

- Select project and heads from dropdown menu
- Check the draft list of activities along with the work-ids. If any wrong work-id is created, then delete it as work-ids cannot be deleted after the approval process
- After checking the work-ids, forwarded it to your WCDC for approval

						- A A+
Watershed Development Compo	onent-Pradhan Mantri Krishi	Sinchayee Yojana 2.0 -	MIS			
Department of Land Resources	(भूमि संसाधन विभाग)	(TESTIN	IG SITE)			Digital
Ministry of Rural Development(- (Power To En
ana and Government of India(भारत सरक						
						Welcome,
Add Initial Project Details	Create Work Id /	EPAs/Livelihood	Activition/ Drov	Justian Sustan	Ň	
Base Line Survey <	Create Work-Id (EFAS/Liveiinood /	Activities/ Fro	Juction System		
	Projects:		Head:			
Physical Plan and Achievement						
Progress during Project implementation	BANKURA-WDC - 21 /202	3-24	✓ Entr	y Point Activity (EPAs)		
1 Updation of Plot wise Details						
Watershed Development Compo	nent-Dradhan Mantri Krishi	Sinchaves Voiana 2.0 -	MIS		^	- A A+
Department of Land Resources		(TESTIN			-	
Ministry of Rural Development(प्रामीण विकास मंत्रालय)	(,			Power To Err
ania ania Government of India(भारत सरक	रि)					Welcome,
Add Initial Project Details		Activitie	s Mapping With BI	ock and Village		
Base Line Survey <	S.No. Name of Ad	ctivity Blo	ck Villag	e Land Identificati	on	Action
Physical Plan and Achievement <						
Progress during Project implementation <		Draft		Allah Marak Isl		
Updation of Plot wise Details			List of Activities \			
Add Details of Ground Water Table	Work-Id Name of Act	ivity	Block	Village	Land Identification	Action
Add details of Additional Parameter of come	24 Others		INDUS	Santara	T1	Delete
Add Details of Newly Created SHGs	25 Others 26 Renovation o	f ponds/ temple tanks	PATRASAYER	Bagmari Sekendar Chak	T2 T3	Delete
Add Details of User Groups	27 Borewell and		RANIBUNDH	Rajakata	T4	Delete
		riana rianp	TO THE OTHER	requirerea	14	
Add Details of Newly FPO Created	28 Borewell and	Hand Pump	BANKURA-I	Ramiibanpur	T5	Delete
Add details of EPAs / Livelihood Activities /			BANKURA-I	Ramjibanpur	т5	Delete
Add details of EPAs / Livelihood Activities / roduction System		Hand Pump 3ANKURA(DI19305AFJ)	BANKURA-I	Ramjibanpur	Т5	Delete
Add details of IEPAs / Livelihood Activities / roduction System	Forward TO District	3ANKURA(DI19305AFJ)		Ramjibanpur	Τ5	Delete
) Add details of EPAs / Livelihood Activities / roduction System) Create Work-Id (EPAs / Livelihood /	Forward TO District E			Ramjibanpur	T5	Doloto
) Add details of EPAs / Livelihood Activities / reduction System) Crease Werkel dd BDas / Livelihood / Waternhed Development Compe Department of Land Resources Ministry of Rural Development	Forward TO District ा paent-Prachan M (भूमि संसाधन विभा प्रामीण विकास मंत्रार Work-	3ANKURA(DI19305AFJ)	×	Ramjibanpur	T5	Doloto
Add details of RPAs / Livelihood Activities / roduction System Create Work-Id (EPAs / Livelihood / Waternhed Development Compo Department of Land Resources	Forward TO District ा paent-Prachan M (भूमि संसाधन विभा प्रामीण विकास मंत्रार Work-	3ANKURA(DI19305AFJ)	~ X	Ramjibanpur	T5	Delete
Add details of EPAs / Livelihood Activities / rotuction system Create Work 10 EPAs / Livelihood / Create Work 10 EPAs / Livelihood Comp Department of Land Resources Ministry of Rural Development Government of India(4/17)	Forward TO District ा paent-Prachan M (भूमि संसाधन विभा प्रामीण विकास मंत्रार Work-	3ANKURA(DI19305AFJ)	× uccossfully !	Ramjibanpur	TS	Digital /
Add details of FPAr / Livelihood Activities / roduction System Contact Work 1 of BEAr / Livelihood / Contact Work 1 of BEAr / Livelihood / Department of Land Resources Ministry of Rural Development Government of Land (HTRT HTRT)	Forward TO District ा paent-Prachan M (भूमि संसाधन विभा प्रामीण विकास मंत्रार Work-	SANKURA(DI19305AFJ) WDC-PMKSY -Id Forwarded to WCDC S	× uccessfully !	lock and Village	ĺ	Digital /
Add details of EPAn / Livelihood Activities / rotuction system Create Work 1 d EPAn / Livelihood / Department of Land Resources Ministry of Runal Devicement Government of India (41R4 41840 Add Initial Project Details	Forward TO Diated (mont-Prachan M (भूमि संसाधन विभा प्रामीण विकास मंत्रार Work रि)	SANKURA(DI19305AFJ) WDC-PMKSY -Id Forwarded to WCDC S	× uccessfully !	lock and Village	ĺ	Digital J Peres to En
Add details of EPAs / Livelihood Activities / Materian Bystem Create Work Ed EPAs / Livelihood / Create Work Ed EPAs / Livelihood / Department of Land Resources Ministry of Rural Development Government of India (1Rd 1800 Add Initial Project Details Covernment of India (1Rd 1800 Covernment of India (1	Forward TO Diated (mont-Prachan M (भूमि संसाधन विभा प्रामीण विकास मंत्रार Work रि)	SANKURA(DI19305AFJ) WDC-PMKSY -Id Forwarded to WCDC S	× uccessfully !	lock and Village	ĺ	Digital J Peres to En
Add datalis of EPAs / Livelihood Activities / concellent Bystem Create Work 1 dB/Bs / Livelihood / Department of Land Resources Ministry of Rural Development Government of India / Liveliho Add Initial Project Details Raa Line Burvey Physical Plan ad Achievement Springer State (Composition of Composition o	Forward TO Diated (mont-Prachan M (भूमि संसाधन विभा प्रामीण विकास मंत्रार Work रि)	AANKURA(D119305AFJ) WDC-PMKSY -Id Forwarded to WCDC 8	× uccessfully !	ock and Village	ĺ	Digital J Peres to En
Add details of EFAs / Livelihood Activities / Oracete Work 1 dEFAs / Livelihood / Protecte Work 1 dEFAs / Livelihood / Department of Land Resources Ministry of Rural Development Orvernment of India (HTCT HTCT Add Initial Project Details Progress during Project Implementation Crogress during Project Implementation Contact of Prot wise Details	Forward TO Diated (mont-Prachan M (भूमि संसाधन विभा प्रामीण विकास मंत्रार Work रि)	ANKURA(D19306AFJ) WDC-PMKSY Id Forwarded to WCDC S		ock and Village	ĺ	Digital J Peres to En
Add details of EPA r Livelihood Activities / Create York of BEPA r Livelihood Activities / Perate York of BEPA r Livelihood / Department of Land Resources Ministry of Rural Development Covernment of India Vitet Teter Add Initial Project Details Physical Plana I Achievement Cyptasian of Project implementation Cyptasian of Project implementation Cyptasian of Project Betails Add Details of Additional Parsmeter of	Forward TO District । (भूति संसर्धन विभा समीण विभास मंत्रार Work (२) . 	ANKURA(D19306AFJ) WDC-PMKSY Id Forwarded to WCDC S		e Land Village With Work Id	on	Welcome,
Add details of FPAr / Livelihood Activities / roduction System Context Control (1870kr / Livelihood 7 Context Control (1870kr / Livelihood 7 Context Control (1870kr / Livelihood 7 Control (1870kr / Livelihood 7 Contro	Forward TO Diabed (affit status of Additional States of Additional Stat	ANKURA(D19306AFJ) WDC-PMKSY Id Forwarded to WCDC S		e Land Village Mith Work Id Villege	on Land Identification	Welcome,
Add details of EPA / Livelihood Activities / Details View of BCPA / Livelihood Activities / Details View of BCPA / Livelihood Activities / Details View of BCPA / Livelihood Activities / Department of Load BcPA / Development Compo Department of Lindle / Livelihood Activities / Department of Lindle / Livelihood Activities / Add Details of Additional Parameter of Livelihood Activities / Livelihood Activities / Add Details of Newly Created BHGs	Forward TO Diatrot ((भूति संसाधन विभा प्रामीण निकास मंत्रार R) 8.No. Name of Ad Work-Id Name of Ad 24 Others 25 Others	ANKURA(D19306AFJ) WDC-PMKSY Id Forwarded to WCDC S	villag List of Activities 1 Block INDUS	Cock and Village Land Identification Vitto Work Id Vittage Sontara	on Land Identification T1	Deleto
Add desials of EPA / Livelinood Activities / Create Vork C di EPA / Livelinood Activities / Denate Vork C di EPA / Livelinood / Correspondential C di EPA / Livelinood / Correspondential C di EPA / Livelinood / Correspondential C di EPA / Livelinood / C di Correspondential C di EPA / Livelinood / C di Desallo of Newly Creased SIIGa Add Desallo of Newly Creased SIIGa	Forward TO Diatrot ((भूति संसाधन विभा प्रामीण निकास मंत्रार R) 8.No. Name of Ad Work-Id Name of Ad 24 Others 25 Others	AANKUPAQD19305AFU) WDO-PMKBY Id Forwarded to WODO 8 Control of the termination of termination of the termination of terminatio		tock and Village Land Identificati	on Land Identification T1	Deleto
Add Initial Project Details Add Initial Project Details Progress during Project Implementation Progress during Project Implementation Opdation of Provide Details Add Details of Ground Water Table	Forward TO Dibits (भूति संसाधन विभ झामीण विकास मंत्रार ()	AANKUPACO119305AFJ) WDO-PMKBY -Id Porwardod to WCDO 8		e Land Identificati Mith Work Id Santara Bagman Bakendar Chak	on Land Identification T1 T2 T3	Action Deteto Deteto

By clicking on "View forwarded list of work-ids" the PIA user can see the details of forwarded work-ids details

Department of Land Resources Ministry of Rural Development(Government of India(भारत सरक	ग्रामीण विकास मंत्रालय)	(TE	STING SITE)			Degital India Power To Expansion
Add Initial Project Details Saae Line Survey Y Physical Plan and Achievement	Create Work-Id View Forwarde		List of Work already approved			reaction, california a
Progress during Project implementation Updation of Plot wise Details Add Details of Ground Water Table	Projects: BANKURA-WDC - 21 /2023-2:	Head	int Activity (EPAs) V Get Forward	ded Work		
Add details of Additional Parameter of Outcome	Project	Work Id	Name of Activity	Block	Village	Currently at
Add Details of Newly Created SHGs	BANKURA-WDC - 21 /2023-24	24 25	Others	INDUS PATRASAYER	Santara Bagmari	WCDC(Omlata) WCDC(Omlata)
Add Details of User Groups		26	Renovation of ponds/ temple tanks Borewell and Hand Pump	PATRASAYER	Sekendar Chak Bajakata	WCDC(Omlata) WCDC(Omlata)
						webercomiata)
Add Details of User Groups Add Details of Newly IPO Created Add details of ISPA / Livelihood Activities / Production System		27	Borewell and Hand Pump	BANKURA-I	Ramjibanpur	WCDC(Omlata)

10.14 EPA/Livelihood/Production System (WCDC Level for Approval)

- Select project and heads from dropdown menu and click Get Pending works button
- If you want to approve/reject the work-ids for one by one projects, then tick the tick box in front of the project or complete/reject all by ticking "Select All" for all
- Mandatorily put remarks if in case of rejection and click on submit button

								A-	A A+
Watershed Development Component Department of Land Resources (भूमि Ministry of Rural Development(प्रामीण Government of India(भारत सरकार)	संसाधन विभ	ताग)	nchaye	e Yojana 2.0 - MI (TESTINC				Û	Digital Ind Power To Empoy
Physical Plan and Achievement Forward/Reject of Physical Plan Forward/Reject of Physical Achievemens	Pending L		of Work-Ic	already approved				We	elcome, Omla
Forward/Reject of Work created Complete/Reject of Work-Id (EPA / Livelihood /Production Syntem)	Projects: BANKUF	A-WDC - 21 /2023-24	Head	t: try Point Activity (EPAs)	∽ Get F	Pending Work			
E PFMS <	Select All	Project	Work- Id	Name of Activity	Block	Village	Remarks	Acti	on
	•	BANKURA-WDC - 21 /2023-24	24	Others	INDUS	Santara		Con	plete Rejec
		BANKURA-WDC - 21 /2023-24	DC - 25 Others		PATRASAYER Bagmari			Con	nplete Rejec
	•	BANKURA-WDC - 21 /2023-24	26	Renovation of ponds/ temple tanks	PATRASAYER	Sekendar Chak		Con	nplete Rejec
		BANKUBA WDC		Borowoll and Hand					

By clicking on "List of already approved Work-ids" WCDC user can view the details of Approved Work-ids

							A- A A+	
erente srek	Watershed Development Componen Department of Land Resources (भूरि Ministry of Rural Development(प्रामी Government of India(भारत सरकार)	ने संसाधन विभ	пग) (TE	2.0 - MIS STING \$	SITE)		Digital India Power To Empower	
Physical Plan			st Of Work-Id List of Work-Id already app	proved			Welcome, Omlata	(WCDC Role) ▼
Forward/Rejec	t of Physical Achievement t of Work created ct of Work-Id (EPA / Livelihood / m)	Projects:	Head: A-WDC - 21 /2023-24 V Entry Point Act	ivity (EPAs)	Get Approved Work			
PFMS	<	S No.	Project Name	Work-Id	Name of Activity	Block	Village	
== Reports	• • • • • • • • • • • • • • • • • • •	1	BANKURA-WDC - 21 /2023-24	25 27 28	Others Borewell and Hand Pump Borewell and Hand Pump	PATRASAYER RANIBUNDH BANKURA-I	Bagmari Rajakata Ramjibanpur	

10.15 Head Wise Work-ids Status

- Select Project and Head from the dropdown menu and click on Get Status button
- Select status as Ongoing/Complete/ForClosed from the menu
- Enter start date in case of ongoing project, complete date in case of status as complete and reason in case of ForClosed project status
- Select convergence as Yes/ No and click on submit button
- •

- 17D -						_				A- A A+	
1	Watershed Development Component-Pradhan Mantu	ri Krisł	ni Sinch		ojana 2.0 - MI TESTING						
	Department of Land Resources (भूमि संसाधन विभाग) Ministry of Rural Development(ग्रामीण विकास मंत्रालय)			,	TESTING	SITE)				Digit Power	<u>al India</u> To Empower
सान्यमेव जयते	Government of India(भारत सरकार)										
	<u></u>									W	elcome, Omlata(PIA Role
Add Initial Project		Head V	Vise Worl	k Status	Head Wise Wo	rk Completed Reco	rds Hea	ad Wise Work Ford	osed Records		
Base Line Survey	<										
Physical Plan and	Achievement <					<u>Hea</u>	ad Wise	Work Status			
Progress during 1	Project implementation <										
Updation of Plot	wise Details	Proje				- Marcelle Libert			Denne A Minnerhander av	3et Status	
Add details of Ad	iditional Parameter of Outcome				- 10 /2023-24	-		ues for the Assette:	ss Persons & Microenterprises 👻 🛛	iet Status	
Add Details of Gr	round Water Table	Kindly	Note Only	UCICETE		Will Be Saved Or U	pdate				
Add Details of Ne	wly Created SHGs	S No.	Select	Work-	Name of Activity	Block	Village	Start Date	Status	Complete Date	Reason
Add Details of Us											
] Add Details of Ne			_		Vegitable/Kirana	PITHORAGARH					
	As / Livelihood Activities /	1	•	32	Shop	PITHORAGARH	Paganna	01-01-2024	OnGoing Ocmplete ForClosed	15-02-2024	
Production System	All / Livelinood Activities /										
Create Work-Id (EPAs / Livelihood / Production							Save/Up	date		
System)											
Work Status (EP.	As / Livelihood / Production System)										
PFMS	<	_	_	_							
of the	Watershed Development Component-Pradhan Manta	ni Katal					-			A- A A+	
	Department of Land Resources (भूमि संसाधन विभाग)	ri Krisi			WDC-PMI	KSY	>				and the second se
	Ministry of Rural Development(ग्रामीण विकास मंत्रालय)		Dov	ou war	t to Save Live	lihood Work-Ic	Status			Digit	<mark>al India</mark> 6 Engine
andra serie	Government of India(भारत सरकार)		1.100								
Add Initial Project						Y	'ea No			, w	elcome, Omlata(PIA Ro
			Visie Wolf	e Status	Head Wise Wo	rk Completed Reco	irds Hea	d Wise Work Forci	osed Records		
Physical Plan and						He	ad Wise	Work Status			
	Project implementation <					11121	au trian	TTOTH ORIGE			
		Proje	cts:								
	ditional Parameter of Outcome	PITH	IORAGA	RH-WDC	- 10/2023-24	- Head:- Live	hhood Activi	ties for the Assetter	ss Persons & Microenterprises 👻	et Statun	
	ound Water Table	Kindly	A DATE OF THE OWNER OF THE OWNER OF			Will Be Saved Or U	pdate			-	
	wly Created SHGs	s No			Name of Activity						
	er Groups										
	wiy FPO Created	140			Vegitable/Kirana	PITHORAGARH	Pananna	01-01-2024	OnGoing Complete ForClosed	15-02-2024	
	As / Livelihood Activities /				Shop						
								Save/Up	date		
Create Work-Id (i System.)	EPAs / Livelihood / Production										
	As / Livelihood / Production System)										
3) YouTube	Watershed Develop @ Email Web Client Si 🥝 @Gov.in e-Forms	1						Google Tran	slate 🔤 BharatVC Sign In		» 🗅 All Bookma
		, v			.gov.in says				_	A- A A+	
1800 A	Watershed Development Component-Pradhan Manta	ri K	ivelihood	Status S	aved Successfully!		-				
THE P	Department of Land Resources (भूमि संसाधन विभाग)						ОК			Digit	al India
	Ministry of Bural Development(ग्रामीण विकास मंत्रालय)							_		U Powert	lo Empower
eroin ant	Government of India(भारत सरकार)										eloome. Omlata(PIA Ro
Add Initial Project	t Details	_									
Base Line Survey		Head V	Vise Work	k Status	Head Wise Wo	rk Completed Reco	ords Hea	ad Wise Work Ford	losed Records		
Physical Plan and						Hea	ad Wise	Work Status			
	Project implementation <		_	_	_						
		Proje	cts:								
	lditional Parameter of Outcome		IORAGAI		- 10/2023-24			ties for the Assette	ss Persons & Microenterprises 👻 🧧	et Status	
		Kindly I	Note Only	Selecte	d Check Box Data	Will Be Saved Or U	pdate				
		S No.			Name of Activity						
		100		100	(1000)						
		35			Vegitable/Kirana						
	As/Livelhood.Activities/	1	C.		Shop	PTHORAGARH	Paganna	01-01-2024	 OnGoing Complete ForClosed 	15-02-2024	
roduction System											
	EPAs / Livelihood / Production							Save/Up	date		
	As / Livelihood / Production System)										

10.16 Month-wise Updation Status of Baseline Plot-wise details

- Select Project and click on Get Data button
- View the status of your baseline data and if there is any update in the plot-wise baseline data, then update your baseline data by clicking on the blue link "Plot-wise details under the updation of plot-wise details".
- Then go to "Month-wise updation status of baseline plot-wise details" sub-menu and crosscheck the baseline data. If any updates for any head are missed then follow the procedure mentioned above.
- Otherwise, after checking, click on the tick box (its compulsory) and forward the baseline data to your WCDC/SLNA for approval.

-				A- A A+						
Watershed Development Component-Pra Department of Land Resources (भूमि संसा Ministry of Rural Development(प्रामीण विव Government of India(भारत सरकार)	धन विभाग)	rishi Sinchayee Yojana 2.0 - MIS (TESTING SI	(TE)		gi <u>tal India</u> er To Empower Velcome, O					
Add Initial Project Details		Month-w	ise Status of Updation of Plot-wise deta		reicome, c					
Base Line Survey	Projects:									
Physical Plan and Achievement		KATNI-WDC - 20 /2022-23 Get Data								
Progress during Project implementation <	Duration of A	chievement: Start Date:01-03-2024 End E	Date:31-03-2024							
□ Updation of Plot wise Details			wise details under the Undetion of Dist :	vice details						
Add Details of Ground Water Table Note* :- If as on data is not correct then update your Plot-wise details under the Updation of Plot-wise details.										
Add details of Additional Parameter of Outcome	SI.No.		Baseline Survey	As on Date						
Add Details of Newly Created SHGs	1	Gross Cropped Area (in ha.)	26.7	25.6						
Add Details of User Groups	2	Tatal Income (Da.)	34363.62	19157.22						
Add Details of Newly FPO Created	2	Total Income (Rs.)	34303.02	19157.22						
Add details of EPAs / Livelihood Activities / roduction System	3	Cultivable Wasteland	4.7	3.6						
Create Work-Id (EPAs / Livelihood / Production	4	Degraded Land	22	22						
System)	5	Rainfed Area	0	0						
Add Initial Project Details	6	Other	0	0						
Base Line Survey	7	Protective Irrigation	0	0						
Physical Plan and Achievement	,	The area ingular								
Progress during Project implementation <	8	Assured Irrigation	0	0						
] Updation of Plot wise Details	9	No Irrigation	0	0						
Add Details of Ground Water Table	10	Single Crop	0	0						
Add details of Additional Parameter of Outcome										
Add Details of Newly Created SHGs	11	Double Crop	0	0						
Add Details of User Groups	12	Multiple Crop	0	0						
Add Details of Newly FPO Created	13	No Crop	0	0						
) Add details of EPAs / Livelihood Activities / roduction System										
Create Work-Id (EPAs / Livelihood / Production System)	It is ce	tified that Plot-wise data has been updated w	herever there have been changes in the Plots.							
 Work Status (EPAs / Livelihood / Production System) 	Forward	DI23413BB ~								

View updated plot-wise data

- 53 -									A	A A+
	Watershed Development Compo		Krishi Sinchaj		NG SITE)					
	Department of Land Resources Ministry of Rural Development((TESTI	NG SILE)				i	Digit Power 1
स्वमेव जवते	Government of India(भारत सरक)								C	
										Wei
Add Initial Proj	ject Details <	Upda	ation of Plo	t wise Deta	ils					
Base Line Surv	ey <	Projects				Village:				
Physical Plan a	and Achievement <		I-WDC - 20 /2022-	23		 Amradance 	i			
Progress durir	ng Project implementation	Plot No.	Survey No. / Gata	No		Plot Area (in	(ha)			
Updation of Pl	ot wise Details	2	110.		✓ 23.2	ind. j.				
Add Details of	Ground Water Table	-								
Add details of	Additional Parameter of Outcome	n Status:			Micro-Irrigat	ion Area:				
Add Details of	Newly Created SHGs	Protec	tive Irrigation			♥ 0.2				
Add Details of	User Groups		Ownership		Owner Name	CI	assification of Land	No.	of Crop	
Add Details of	Newly FPO Created									
	EPAs / Livelihood Activities /	Priva	ate	ram		Degrade	ed Land	▼ Si	ngle Crop	~
oduction Syste Add Initial Proj	m ject Details				Added	l Crop Detail				
Base Line Surv	ey K	SI.				tion per Hectare	Avg. Income per			
Physical Plan a	and Achievement <	No.	Сгор Туре	Area(ii		Quintal)	Quintal (in Rs.)	Total In	come (in Rs.	.) Delete
Progress durir	ng Project implementation <	1	Cereals	12	12		23	3312		Delete
Jpdation of Pl	ot wise Details		Corouis	14			2.0	OUTE		
Add Details of	Ground Water Table	2	Fiber Crops	10	2.1		1.2	25.20	0000000000	Delete
Add details of	Additional Parameter of Outcome									
Add Details of	Newly Created SHGs					Single Crop				
Add Details of	User Groups		Crop A	rea (in ha)	op production per Hecta (in Quintal)		come per I (in Rs.) Total In	come (in Rs		
Add Details of	Newly FPO Created	Crop		:ol-A)	(col-B)			col-B"col-C		
Add details of	EPAs / Livelihood Activities /	Oilse	e v 0.2	1	1	1.0	0.220	0000000000	Add C	rop Detail
oduction Syste	m									
pdation of Plot	wise Details				Add N	lew Crop Deta	il			
	round Water Table			Crop Area (Crop productio in ha) (in Qui		Avg. Income per Quintal (in Rs.)	Total Incom	e (in Rs.)	
dd details of Ac	iditional Parameter of Outcome		Сгор Туре	(col-A			(col-C)	(col-A*col-		Action
	swly Created SHGs						1.0	0.2200000	000000	telete
Add Details of No			Oilseeds	0.2	1.1		1.0	0.2200000	000000	
Add Details of Us			Oilseeds	0.2	1.1		1.0	0.2200000	000000	

After filling the update data, update the plot-wise baseline data by clicking on the Update button.

M Gmail 🖬 YouTube 😴 Maps 🍝 Download He ji Lov	wdcpmksy.do	olr.gov.in says					All Bookmarks
Watershed Development Component-Pradhan Mantri Krishi Department of Land Resources (भूमि संसाधन विभाग) Ministry of Rural Development(ग्रामीण विकास मंत्रालय) Government of India(भारत सरकार)		Il season data of selected villa	ge ? OK Cancel			ĺ	Digital India Power To Empower
Add Initial Project Details		p Area (in ha)	(in Quintal)	Quintal (in Rs.)	Total Income (in Rs.)		Welcome, Omlata(PIA Role) -
Base Line Survey	Crop Type	(col-A)	(col-B)	(col-C)	(col-A*col-B*col-C)	Action	
Physical Plan and Achievement	Sele 🗸					Add Crop Deta	a l
Progress during Project implementation							
Updation of Plot wise Details			Add New Crop	p Detail			
Add Details of Ground Water Table			Crop production per Hect				
Add details of Additional Parameter of Outcome	Crop Type	Crop Area (in ha) (col-A)	(in Quintal) (col-B)	Quintal (in (col-C		me (in Rs.) I-B*col-C) Act	ion
Add Details of Newly Created SHGs						dek	
Add Details of User Groups	Oilseeds	0.2	1.1	1.0	0.220000	00000000	ne -
Add Details of Newly FPO Created							
Add details of EPAs / Livelihood Activities / Production	Update						

You can see below the status of the plot for which the plot-wise baseline data has been updated.

				A- A
Watershed Development Component-Pradhan Mantri Kr Department of Land Resources (भूमि संसाधन विभाग) Ministry of Rural Development(प्रामीण विकास मंत्रालय) Government of India(भारत सरकार)	ishi Sinchay	ree Yojana 2.0 - MIS (TESTING SITE)		ð
Add Initial Project Details		Month-wi	se Status of Updation of Plot-wise deta	ils
Add Details of Ground Water Table Add Details of Ground Water Table	Duration of A		Cet Data ate: 31-03-2024 wise details under the Updation of F	Not-wise details.
Add details of Additional Parameter of Outcome	SI,No,		Baseline Survey	As on Date
Add Details of Newly Created SHGs				
Add Details of User Groups	1	Gross Cropped Area (in ha.)	26.9	25.8
Add Details of Newly FPO Created	2	Total Income (Rs.)	34363.84	19157.44
Add details of EPAs / Livelihood Activities / Production System	3	Cultivable Wasteland	4.7	3.6
Create Work-Id (EPAs / Livelihood / Production System)	4	Degraded Land	22.2	22.2
U Work Status (EPAs / Livelihood / Production System)	5	Rainfed Area	0	0
□ Month-wise Status of Updation of Plot-wise details				
PFMS <	6	Other	0	0

After updating all plot-wise baseline data, forwarded it to your WCDC/SLNA for approval.

	Watershed Development Component-Pradhan A Department of Land Resources (भूमि संसाधन विभ Ministry of Rural Development(भागीण विकास मंत्रा Government of India(भारत सरकार)	WDC-PM Do you want to Form Updated Achiev	ward the Baseline		Digital India Proof To Impose	
Add Initial Pro	tect Details					Welcome, Omlata(F
Base Line Surv		5		Ok Cancel		
	and Achievement <	6	Other	0	0	
Progress durin	ng Project implementation	7	Protective Irrigation			
	ot wise Details	8	Assured Irrigation			
	Ground Water Table					
	Additional Parameter of Outcome	9	No irrigation	0		
	Newly Created SHGs	10	Single Crop	0	0	
	User Groups	11	Double Crop			
	Newly FPO Created					
Add details of System	EPAs / Livelihood Activities / Production	12	Multiple Crop	0	0	
	d (EPAs / Livelihood / Production System)	13	No Crop			
	EPAs / Livelihood / Production System)					
	atus of Updation of Plot-wise details	🖬 💠 it is d	certified that Plot-wise data has be	en updated wherever there have been change	s in the Plots.	
PFMS	<	Forward	DI23413BB	*		
Reports	<					

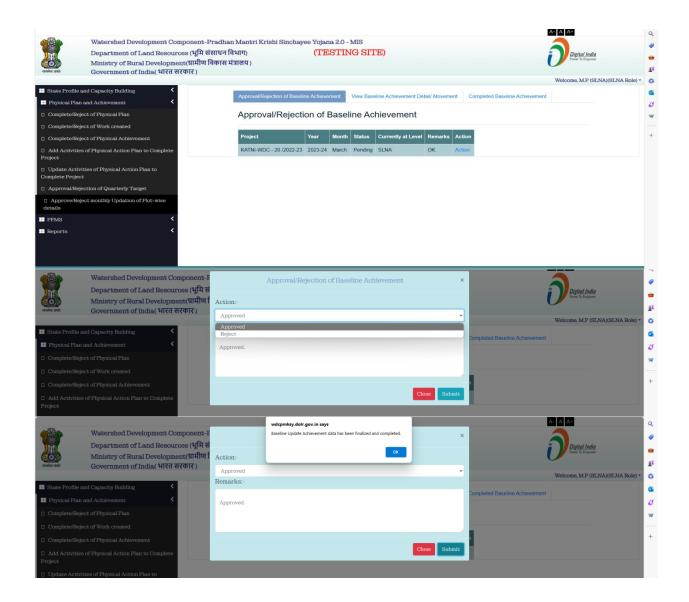
10.17 Baseline Monthly Status (WCDC Level for Approval)

- Click on Approval/Rejection of Baseline monthly status link under the action head
- Choose Action as Approved or Reject from the dropdown
- Mandatorily put remarks if in case of rejection and click on submit button

Watershed Development Component-Pr Department of Land Resources (भूमि संस Ministry of Rural Development(प्रामीण वि Government of India(भारत सरकार)		Digital India Press' & Expense Welcome, Omlasta(WCDC Role) *
Physical Plan and Achievement Forward/Reject of Physical Plan Forward/Reject of Physical Plan Forward/Reject of Work created Complete/Reject of Work / Livelihood / Production System	Approval/Rejection of Baseline Achievement View Baseline Achievement Detail Movement Completed Baseline Achievement Approval/Rejection of Baseline Achievement Achievement Detail Movement Completed Baseline Achievement Project Year Month Status Currently at Level Remarks Action KATNI-WDC - 20 /2022-23 2023-24 March Pending District Action	
detalls PPMS C Reports C		
Watershed Development Component-F Department of Land Resources (भूमि सं Ministry of Rural Development(प्रामीण हि Government of India(भारत सरकार)	Approval/Rejection of Baseline Achievement × Action:- Approved •	Welcome, Omlata(WCDC Role) *
Physical Plan and Achievement. Forward/Reject of Physical Plan Forward/Reject of Physical Achievement Forward/Reject of Work-Id (EPA / Livelihood / Production System) Approve/Reject monthly Updation of Plot-wise	Approved Completed Baseline Achievement OK. Image: Close Baseline Achievement	
Watershed Development Component-E Department of Land Resources (भूमि सं Ministry of Rural Development(प्रामीण f Government of India(भारत सरकार)	Approval/Rejection of Baseline Achievement × Action:- Approved v	Digital India Free & Impure Welcome, Omlata(WCDC Role) •
Physical Plan and Achievement Forward/Reject of Physical Plan Forward/Reject of Physical Achievement Forward/Reject of Work oreated Complete/Reject of Work-1d (EPA / Livelihood / Production System) Approve/Reject monthly Updation of Plot-wise details FFMIS ForMs K	Remarks:- OK. OK. Close Submit Close Submit Close Submit Close Submit	

10.18 Baseline Monthly Status (SLNA Level for Approval)

- Click on Approval/Rejection of Baseline monthly status link under the action head
- Choose Action as Approved or Reject from the dropdown
- Mandatorily put remarks if in case of rejection and click on submit button



11. Reports



11. 1 Format P1- Year wise List of Sanctioned Projects

OGIN ^A REGISTER

All amounts(in Rs lakhs), All Area in Ha.

splay 10 v	Records Excel PDF						8	P
S.No 25	State Name 🛛 💠	Financial Year 🛊	Project Name 🔹	Project Start Date 🛊	Area Sanctioned 🗍	Total Cost 🛊	Central Share 🛊	State Share 🛊
50 All		3	4	5	6	7	8	9
1	ANDHRA PRADESH	2021-22	Alluri Sitharama Raju-WDC - 1 /2021-22	20/01/2022	5000	1100.00	660.00	440.00
2	ANDHRA PRADESH	2021-22	Anakapalli-WDC - 1 /2021-22	20/01/2022	5000	1100.00	660.00	440.00
3	ANDHRA PRADESH	2021-22	Anakapalli-WDC - 2 /2021-22	20/01/2022	5000	1100.00	660.00	440.00
4	ANDHRA PRADESH	2021-22	ANANTAPUR-WDC - 1 /2021-22	20/01/2022	3460	968.80	581.28	387.52
5	ANDHRA PRADESH	2021-22	ANANTAPUR-WDC - 2 /2021-22	20/01/2022	3199	895.72	537.43	358.28
6	ANDHRA PRADESH	2021-22	ANANTAPUR-WDC - 3 /2021-22	20/01/2022	3774	1056.72	634.03	422.68
7	ANDHRA PRADESH	2021-22	ANANTAPUR-WDC - 4 /2021-22	20/01/2022	3958	1108.24	664.94	443.29
8	ANDHRA PRADESH	2021-22	ANANTAPUR-WDC - 5 /2021-22	20/01/2022	2507	701.96	421.17	280.78

11. 2 Format P2- Project Location Details



11. 3 Format SB1- State wise details of Baseline Survey

स्टल्प्रमेव जवते	

Watershed Development Component-Pradhan Mantri Krishi Sinchayee Yojana 2.0 - MIS Department of Land Resources (धूमि संसाधन विषण) (TESTING SITE) Ministry of Rural Development (आमीण विकास मंत्रालय) Government of India (भागत सरका)

♠ 2=ABOUT
BREPORTS
III DASHBOARD •
III DOCUMENTS •
III CONTACT US •

NTACT US - TESTING SITE

Digital India Power To Empower

→]LOGIN ≜REGISTER

			Stat	e wise details of Base	elinė Survėy o	f WDC-PMKSY 2.0)				
State	ALL	✓ Get Data									
Excel			•								
										All area in ha.	
									All amo	unts are Rs. in Lakh	
S.No.	State	Plot Area	Cultivable Wasteland	Classification (Degraded Land	Rainfed	Forest Land	Others	Net Sown Area	Grossed Cropped Area	Total Income	
1	2	3	4	5	6	7	8	9	10	11	
1	ANDHRA PRADESH	425				425		325.99	346.18	163.416	
2	ARUNACHAL PRADESH									0	
3	ASSAM	4908				4908		3931.20	4254.20	2,223.375	
4	BIHAR	8941				8941		4973.00	9688.00	6,911.328	
5	CHHATTISGARH									0	
6	GOA									0	
7	GUJARAT									0	
8	HARYANA	234				234		23.00	23.00	3.082	
9	HIMACHAL PRADESH	1837				1837		1263.00	1363.00	8.628	
10	JHARKHAND									0	1
11	KARNATAKA	2553				2553		1262.00	2482.00	4,400.834	
12	KERALA									0	
13	MADHYA PRADESH	6996				6996		4164.00	8199.20	70,534.592	
14	MAHARASHTRA									0	
15	MANPUR	802				802		351.03	351.03	350.106	
16	MEGHALAYA									0	
17	MIZORAM	2502				2502		979.00	1054.00	5,241.606	
18	NAGALAND									0	
19	ODISHA									0	
20	PUNJAB	50				50				0	
21	RAJASTHAN	0				0				0	
22	SIKKIM									0	
23	TAMIL NADU									0	
24	TELANGANA									0	
25	TRIPURA									0	
26	UT of JAMMU AND KASHMIR									0	
27	UT of LADAKH									0	
28	UTTARAKHAND									0	
29	UTTAR PRADESH									0	
30	WEST BENGAL									0	
	Total	29,248	0	0	0	29,248	0	17,272.22	27,760.61	89,836.968	

11. 4 Format SB2- Net treatable area in State

मिय जपते	Departme	d Development C ent of Land Reso of Rural Developi	ırces (भूमि सं	साधन विभाग)	Krishi Sinchayee	Yojana 2.0 - MIS (TESTING SITE)	Digital India Former To Empower	
	Governme	ent of India (भारत स	रकार)	DOCUMENTS -	CONTACT US •	TESTING SITE	-IJLOGIN	Å REGISTER

Format SB2- Net treatable area in State

Excel	PDF												
All Area	All Areas in Lakh Ha												
S.No.	State Name	Total no. of Districts	Total no. of Blocks	Total no. of Micro- watersheds	Total geographical area	Total untreatable area*	Area covered under pre-IWMP projects (Lakh ha.)	Area covered under other watershed programmes	Area sanctioned under WDC- PMKSY 2.0 so far	Total area with assured irrigation	Net treatable area(6-7-8-9-10-11)		
1		3	4	5	6	7	8	9	10	11	12		
1	BIHAR	38	105	150	10.50000	20.10000	15.10000	18.33000	1.76511	13.55000	79.34511		
2	KARNATAKA	26	36	563	5634.00000	453.00000	56344.00000	453.00000	3.04777	53453.00000	116340.04777		
	Grand Total	64	141	713	5644.50000	473.10000	56359.10000	471.33000	4.81288	53466.55000	116419.39288		
	der habitation, steep slopes, snow co												

							State wise d	letails of B	aseline Survey	vs Outcon	ne of WDC-PN	IKSY 2.0						
State	E	BIHAR		~	Get Data													
Excel																		
																	All All amounts are I	ll area in ha Rs. in Lakh
							Classificatio	n of Land										
			Cultivable W	asteland	Degraded	Land	Rainfe	ed	Forest L	and	Other	rs	Net Sowr	I Area	Grossed Crop	oped Area	Total Inc	come
S.No.	State	Plot Area	As on Baseline	As on date	As on Baseline	As on date												
1	2	3	4	5	6	7	8	9	10	11	12	13	14	15	16	17	18	19
1	BIHAR	3650							3300	3300			1600	1600	3200	3200	3,143	3,143
To	otal	3,650	0	0	0	0	0	0	3,300	3,300	0	0	1,600	1,600	3,200	3,200	3,143	3,143

11. 5 Format T1- Physical Action Plan of a Project Periodically

			Format T1- Physical	Action Plan of a Project Pe	riodically			
tate:		District:	Project:	From Year:	To Year:			
BIHAR	~	BANKA	► BANKA-WDC - 4 /2021-22	∽ 2021-22	∽ 2021-22	~	Get Re	eport
	Excel PDF							
						Physical Target		
	Name of the Activity	у			Unit	2021-22	Total	
			1		2	3	4	
	1. Area brought unde	er Afforestation / Agriculture / Pasture	etc.					
	1.1 Total Afforesta	ition			ha	100.99	100.99	
	1.2 Total Additiona	al Agriculture			ha	0.0	0.0	
	1.3 Total Pasture				ha	0.0	0.0	
	1.4 Medicinal Plan	nts			ha	45.00	45.0	
	1.5 Others				ha	0.0	0.0	
	2. Area brought unde	er Horticulture						
	2.1 Pomology/Frui	ticulture			ha	405.00	405.0	
	2.2 Organic Farmi	inig			ha	77.00	77.0	
	2.3 Olericulture				ha	0.0	0.0	
2.4 Floriculture					ha		0.0	0.0
2.5 Others					ha		0.0	0.0
Area covered un	der Soil and Moistur	e conservation activities						
3.1 Staggered T	renching				ha		0.0	0.0
3.2 Contour Bur	nding				ha		0.0	0.0
3.3 Graded Bun	ding				ha		700.00	700.0
3.4 Bench Terra	cing				ha		88.00	88.0
3.5 Others					ha		0.0	0.0
4. Water Harvestin	g Structure (New cre	eated)						
4.1 Farm Ponds	;				nos		0.0	C
4.2 Check dams	3				nos		50.00	50.0
4.3 Nallah Bund	Is				nos		0.0	C
4.4 Percolation	tanks				nos		20.00	20.0
4.5 Ground Wat	er recharge Structure	e			nos		0.0	C
4.6 Gully plugs					nos		0.0	(
4.7 Others					nos		0.0	0

i. Water Harvesting Structure (Renovated)			
5.1 Farm Ponds	nos	0.0	C
5.2 Check dams	nos	0.0	C
5.3 Nallah Bunds	nos	0.0	C
5.4 Percolation tanks	nos	0.0	C
5.5 Ground Water recharge Structure	nos	100.00	100.0
5.6 Gully plugs	nos	0.0	C
5.7 Others	nos	0.0	C
6. Area brought under Protective Irrigation (Command area - New created WHS)			
6.1 Farm ponds	ha	45.33	45.33
6.2 Check dams	ha	0.0	0.0
6.3 Nallah Bunds	ha	0.0	0.0
6.4 Others	ha	0.0	0.0
7. Area brought under Protective Irrigation (Command area - Renovated WHS)			
7.1 Farm ponds	ha	0.0	0.0
7.2 Check dams	ha	0.0	0.0
7.3 Nallah Bunds	ha	45.00	45.0
7.3 Nallah Bunds 7.4 Others	ha ha	45.00 0.0	45.0 0.0
7.4 Others			
7.4 Others 8. Vegetative and Engineering Structure	ha	0.0	0.0
7.4 Others 8. Vegetative and Engineering Structure 8.1 Earthen Checks	ha Cubic meter	0.0	0.0 0.0
7.4 Others 8. Vegetative and Engineering Structure 8.1 Earthen Checks 8.2 Brushwood Checks	ha Cubic meter Rmt	0.0 0.0 78.00	0.0 0.0 78.0
7.4 Others 8. Vegetative and Engineering Structure 8.1 Earthen Checks 8.2 Brushwood Checks 8.3 Loose Boulders	ha Cubic meter Rmt Cubic meter	0.0 0.0 78.00 0.0	0.0 0.0 78.0 0.0
7.4 Others 8. Vegetative and Engineering Structure 8.1 Earthen Checks 8.2 Brushwood Checks 8.3 Loose Boulders 8.4 Gabion Structure	ha Cubic meter Rmt Cubic meter Cubic meter Cubic meter	0.0 0.0 78.00 0.0 0.0	0.0
7.4 Others 8. Vegetative and Engineering Structure 8.1 Earthen Checks 8.2 Brushwood Checks 8.3 Loose Boulders 8.4 Gabion Structure 8.5 Irrigation/Drainage Channel	ha Cubic meter Rmt Cubic meter Cubic meter Cubic meter Rmt	0.0 0.0 78.00 0.0 0.0 55.00	0.0 0.0 78.0 0.0 55.0

11. 6 Format A2- Physical Achievement of Activities/Work

Real	्र जा मेव जावते	Departme Ministry o	l Development C nt of Land Resou f Rural Developn nt of India (भारत सर	ırces (भूमि संसाध nent (ग्रामीण विव	धन विभाग)	Krishi Sinchayee	Yojana 2.0 - 1 (TESTIN					Digital India Power To Empower	
ħ	*ABOUT	REPORTS 8	III DASHBOARD -	⊕sites •	DOCUMENTS •	CONTACT US -	TES	STING SIT	Έ			JLO	GIN ≜REGIST
					Format	A2- Physical Achiev	rement of Activi	ities/ Work					
			State: *		District: *	F	Project: *		Financial Y	Year: *			
			All		~All	v	All	~	All			~	
			Head: *		Activity: *	A	Activity Type: *					_	
			All		~All	v	All	~		Get Repor	t		
		Excel PDF	District	Project	t FY	Head		Activity		Activity Type	Work ID	Total Achievement for selected FY till date	

State	District	Project	FY	Head	Activity	Activity Type	Work ID	Total Achievement for selected FY till date
1	2	3	4	5	6	7	8	9
BIHAR	BANKA	BANKA-WDC - 4 /2021-22	2021-22	Area brought under Horticulture	Pomology/Fruticulture	Mango	15548	0
BIHAR	BANKA	BANKA-WDC - 1 /2021-22	2021-22	Area brought under Afforestation / Agriculture / Pasture etc.	Total Afforestation		16192	0
BIHAR	BANKA	BANKA-WDC - 4 /2021-22	2021-22	Area brought under Horticulture	Pomology/Fruticulture	Cahsew	16193	0
BIHAR	BANKA	BANKA-WDC - 4	2021-22	Springsheds	Springsheds rejuvenated		16194	0

11. 7 Format A1- Physical Target/Achievement of Projects in a Year (Month Wise)

स्वमेव जब्हे

Watershed Development Component-Pradhan Mantri Krishi Sinchayee Yojana 2.0 - MIS (TESTING SITE) Department of Land Resources (भूमि संसाधन विभाग) Ministry of Rural Development (ग्रामीण विकास मंत्रालय) Government of India (भारत सरकार) TESTING SITE ♠ #ABOUT BREPORTS IL DASHBOARD - ⊕SITES - DOCUMENTS - B CONTACT US -

<u>Digital India</u>

JLOGIN & REGISTER

	Form	nat A1- Physic	cal Tarç	get/Acl	nievem	nent of F	Project	s in a '	Year(N	Month	Wise)					
State *All States	~	District *	All	v	Proj	ect*	All	~	F	inancia	l Year *		2021-22	2	v	Get Report
Excel													Select ' 021-22	Year		
State :All States District :All	Project :A	II Financial	Year :	2021-22	2								021-22			
							D	hysical	Achie	vement						
Name of the Activity	Unit	Physical Target						-								Achievement % (16*100/3)
			Jan	Feb	Mar	Apr	Мау	Jun	Jul	Aug	Sep	Oct	Nov	Dec	Total	
1	2	3	4	5	6	7	8	9	10	11	12	13	14	15	16	17
1. Area brought under Afforestation / Agriculture / Pasture etc.																
1.1 Total Afforestation	ha	3,115.99	2.00	5.00	0.00	300.00	0.00	0.00	0.00	0.00	0.00	0.00	0.00	0.00	307.00	9.85 %
1.2 Total Additional Agriculture	ha	2,350.00	0.00	0.00	0.00	0.00	0.00	0.00	0.00	0.00	0.00	0.00	0.00	0.00	0.00	0.00 %
1.3 Total Pasture	ha	789.00	0.00	0.00	0.00	0.00	0.00	0.00	0.00	0.00	0.00	0.00	0.00	0.00	0.00	0.00 %
1.4 Medicinal Plants	ha	160.00	1.00	0.00	2.00	0.00	0.00	0.00	0.00	0.00	0.00	0.00	0.00	0.00	3.00	1.88 %
1.5 Others	ha	0.00	0.00	0.00	0.00	0.00	0.00	0.00	0.00	0.00	0.00	0.00	0.00	0.00	0.00	0.00 %
2. Area brought under Horticulture																
2.1 Pomology/Fruticulture	ha	3,855.00	2.00	0.00	0.00	400.00	0.00	0.00	0.00	0.00	0.00	0.00	0.00	0.00	402.00	10.43 %
2.2 Organic Farminig	ha	1,200.00	0.00	0.00	0.00	0.00	0.00	0.00	0.00	0.00	0.00	0.00	0.00	0.00	0.00	0.00 %
2.3 Olericulture	ha	1,505.00	0.00	0.00	0.00	0.00	0.00	0.00	0.00	0.00	0.00	0.00	0.00	0.00	0.00	0.00 %
2.4 Floriculture	ha	130.00	0.00	0.00	0.00	0.00	0.00	0.00	0.00	0.00	0.00	0.00	0.00	0.00	0.00	0.00 %
2.5 Others	ha	0.00	0.00	0.00	0.00	0.00	0.00	0.00	0.00	0.00	0.00	0.00	0.00	0.00	0.00	0.00 %
3. Area covered under Soil and Moisture conservation activities																
3.1 Staggered Trenching	ha	765.00	0.00	0.00	5.00	0.00	0.00	0.00	0.00	0.00	0.00	0.00	0.00	0.00	5.00	0.65 %
3.2 Contour Bunding	ha	1,230.00	0.00	0.00	0.00	0.00	0.00	0.00	0.00	0.00	0.00	0.00	0.00	0.00	0.00	0.00 %
3.3 Graded Bunding	ha	2,296.31	0.00	0.00	13.00	0.00	0.00	0.00	0.00	0.00	0.00	0.00	0.00	0.00	13.00	0.57 %
3.4 Bench Terracing	ha	88.00	0.00	0.00	0.00	0.00	0.00	0.00	0.00	0.00	0.00	0.00	0.00	0.00	0.00	0.00 %
3.5 Others	ha	0.00	0.00	0.00	0.00	0.00	0.00	0.00	0.00	0.00	0.00	0.00	0.00	0.00	0.00	0.00 %
4. Water Harvesting Structure (New created)															
4.1 Amrit Sarovar	nos	63	0	0	0	0	0	0	0	0	0	0	0	0	0	0.00 %
4.2 Farm Ponds	nos	82	0	0	0	0	0	0	0	0	0	0	0	0	0	0.00 %
4.3 Check dams	nos	130	0	0	0	0	0	0	0	0	0	0	0	0	0	0.00 %
4.4 Nallah Bunds	nos	43	0	0	0	0	0	0	0	0	0	0	0	0	0	0.00 %
4.5 Percolation tanks	nos	100	0	0	0	0	0	0	0	0	0	0	0	0	0	0.00 %
4.6 Ground Water recharge Structure	nos	140	0	0	0	0	0	0	0	0	0	0	0	0	0	0.00 %
4.7 Gully plugs	nos	0	0	0	0	0	0	0	0	0	0	0	0	0	0	0.00 %

4.8 Others	nos	4	0	0	0	0	0	0	0	0	0	0	0	0	0	0.00 %
5. Water Harvesting Structure (Renovated)																
5.1 Amrit Sarovar	nos	185	0	0	0	0	0	0	0	0	0	0	0	0	0	0.00 %
5.2 Farm Ponds	nos	25	0	0	0	0	0	0	0	0	0	0	0	0	0	0.00 %
5.3 Check dams	nos	5	0	0	0	0	0	0	0	0	0	0	0	0	0	0.00 %
5.4 Nallah Bunds	nos	75	0	0	0	0	0	0	0	0	0	0	0	0	0	0.00 %
5.5 Percolation tanks	nos	45	0	0	0	0	0	0	0	0	0	0	0	0	0	0.00 %
5.6 Ground Water recharge Structure	nos	130	0	0	0	0	0	0	0	0	0	0	0	0	0	0.00 %
5.7 Gully plugs	nos	60	0	0	0	0	0	0	0	0	0	0	0	0	0	0.00 %
5.8 Others	nos	10	0	0	0	0	0	0	0	0	0	0	0	0	0	0.00 %
6. Area brought under Protective Irrigation (Command area - New created WHS)																
6.1 Farm ponds	ha	4,481.66	0.00	0.00	0.00	402.00	0.00	0.00	0.00	0.00	0.00	0.00	0.00	0.00	402.00	8.97 %
6.2 Check dams	ha	1,472.00	1.00	0.00	0.00	200.00	0.00	0.00	0.00	0.00	0.00	0.00	0.00	0.00	201.00	13.65 %
6.3 Nallah Bunds	ha	0.00	0.00	0.00	0.00	0.00	0.00	0.00	0.00	0.00	0.00	0.00	0.00	0.00	0.00	0.00 %
6.4 Others	ha	375.00	0.00	0.00	0.00	200.00	0.00	0.00	0.00	0.00	0.00	0.00	0.00	0.00	200.00	53.33 %
7. Area brought under Protective Irrigation (Command area - Renovated WHS)																
7.1 Farm ponds	ha	650.00	0.00	0.00	0.00	450.00	0.00	0.00	0.00	0.00	0.00	0.00	0.00	0.00	450.00	69.23 %
7.2 Check dams	ha	400.00	0.00	0.00	0.00	260.00	0.00	0.00	0.00	0.00	0.00	0.00	0.00	0.00	260.00	65.00 %
7.3 Nallah Bunds	ha	2,940.66	0.00	0.00	0.00	0.00	0.00	0.00	0.00	0.00	0.00	0.00	0.00	0.00	0.00	0.00 %
7.4 Others	ha	150.00	0.00	0.00	0.00	200.00	0.00	0.00	0.00	0.00	0.00	0.00	0.00	0.00	200.00	100.00 %
8. Vegetative and Engineering Structure																
8.1 Earthen Checks	Cubic meter	733.16	0.00	0.00	0.00	50.00	0.00	0.00	0.00	0.00	0.00	0.00	0.00	0.00	50.00	6.82 %
8.2 Brushwood Checks	Rmt	912.87	0.00	0.00	0.00	0.00	0.00	0.00	0.00	0.00	0.00	0.00	0.00	0.00	0.00	0.00 %
8.3 Loose Boulders	Cubic meter	106.93	0.00	0.00	0.00	0.00	0.00	0.00	0.00	0.00	0.00	0.00	0.00	0.00	0.00	0.00 %
8.4 Gabion Structure	Cubic meter	88.66	0.00	0.00	0.00	0.00	0.00	0.00	0.00	0.00	0.00	0.00	0.00	0.00	0.00	0.00 %
8.5 Irrigation/Drainage Channel	Rmt	365.25	0.00	0.00	0.00	0.00	0.00	0.00	0.00	0.00	0.00	0.00	0.00	0.00	0.00	0.00 %
8.6 Others	nos	0	0	0	0	0	0	0	0	0	0	0	0	0	0	0.00 %
9. Springsheds																
9.1 Springsheds rejuvenated	nos	412	0	0	0	0	0	0	0	0	0	0	0	0	0	0.00 %

11. 8 Format O2- Project wise Ground Water Table

ere ere	ि भूषि मेव जपते	Departmen Ministry of	l Development Con ut of Land Resour f Rural Developme ut of India (भारत स	ces (भूमि सं ent (ग्रामीण f	साधन विभाग)	Krishi Sinchayee Y		S-PMKSY) STING SITE)	Digital India Power To Empower	
ħ	ABOUT	REPORTS	III DASHBOARD -	⊕sites •	DOCUMENTS •	CONTACT US -	TE	STING SITE	→]LOG	N ^A REGISTER
					Format O2- P	roject wise Ground W	ater Table			
		State * BIHA	R	v)istrict * BANKA	v	Project*	BANKA-WDC - 1 /2021-22	✓ Get Report	
	ſ	Excel								
		State : BIHAR	District : BANKA P	oject: BANK	A-WDC - 1 /2021-22					

Excel						
State :	BIHAR District: BANKA Project: BANKA-WD)C - 1 /2021-22				
		Depth of Ground Wa	iter (Baseline Survey)	Depth o	f Ground Water (During	Project Period)
S.No.	Project Name	Depth of Ground Water (E	Post-Monsoon (in meter)	Financial Year	Pre-Monsoon (in meter)	Post-Monsoon (in meter)
1	2	3	4	5	6	7
1	BANKA-WDC - 1 /2021-22	230.00	21.00	2021-22	71.00	12.00
				2022-23	12.00	5.00

11. 9 Format O4- State wise details of Baseline Survey VS Outcome

	Depar Minist	tment o	of Land Resoural Develop	ources (भ pment (ग्रा	ent-Pradha गूमि संसाधन विभाग) मोण विकास मंत्राल)	i Krishi Sino	hayee Y	ojana 2.0 - N (TESTIN)				Ð	Digital India Power To Empower		
22	Gover ABOUT		of India (भारत SHBOARD •		- DOCUM	ENTS •	CONTACT	US -	TESI	ING S	SITE						-JLOGIN	AREGIS
						Ctat	o wino dotaila	of Racoli	ne Survey vs			(e)						
						Sidi	e wise details	UI Daseli	ne survey vs	Outcome		GT 2.0						
	ALL		~	Get Data														
																	A All amounts are	All area in I e Rs. in La
							Classificatio	on of Land										
			Cultivable W	/asteland	Degrade	d Land	Rainf	ed	Forest I	_and	Othe		Net Sow	n Area	Grossed Cro	pped Area	Total In	come
	State	Plot Area	As on Baselin e	As on date	As on Baseline	As on date	As on Baseline	As on date	As on Baseline	As on date	As on Baseline	As on date	As on Baseline	As on date	As on Baseline	As on date	As on Baseline	As on date
	2	3	4	5	6	7	8	9	10	11	12	13	14	15	16	17	18	19
	ANDHRA PRADESH	5404							425	425			325.99	325.49	346.18	345.68	163.416	163.7
	ARUNACHAL PRADESH	20															0	
	ASSAM	4942							4908	4908			3931.20	3931.20	4254.20	4254.20	2,223.375	2,223.
	BIHAR	9941							8941	8941			4973.00	3964.00	9688.00	6928.00	6,911.328	2,739.
	CHHATTISGARH																0	
	GOA																0	
	GUJARAT																0	
	HARYANA	734							234	234			23.00	23.00	23.00	23.00	3.082	3.
	HMACHAL PRADESH	2087							1837	1837			1263.00	563.00	1363.00	563.00	8.628	7.3
	JHARKHAND	2007							1057	1001			1200.00	000.00	1505.00	000.00	0.020	
	KARNATAKA	3197							2553	2553			1262.00	868.00	2482.00	1388.00	4,400.834	4,368.
	KERALA	3															0	
	MADHYA PRADESH	8042							6996	6996			4164.00	3657.00	8199.20	7579.20	70,534.592	70,512
	MAHARASHTRA	1329							802	802			351.03	351.03	351.03	351.03	0 350.106	350.
	MEGHALAYA	1020							002	002			001.00	001.00	551.65	001.00	0	
	MIZORAM	2522							2502	2502			979.00	979.00	1054.00	1054.00	5,241.606	5,277.
	NAGALAND																0	
	ODISHA																0	
	PUNJAB	50							50	50							0	
	SIKKIM	U							0	0							0	
	TAMIL NADU																0	
	TELANGANA	16															0	
	TRIPURA																0	
	UT of JAMMU AND KASHMIR																0	
	UT of LADAKH																0	
	UTTARAKHAND																0	
	WEST BENGAL																0	
	Total	38,287	0	0	0	0	0	0	29,248	29,248	0	0	17,272.22	14,661.72	27,760.61	22,486.11	89,836.968	85,646.2

11. 10 Format O3- State wise Plot wise Outcome details

Watershed Development Component-Pradhan Mantri Krishi Sinchayee Yojana 2.0 - MIS Department of Land Resources (अग्नि संसाधन विभाग) (TESTING SITE) Ministry of Rural Development (यामीण विभास मंत्रावस) Government of India (भारत सरकार) ® REPORTS # DASHBOARD - ©SITES - © DOCUMENTS - © CONTACT US - TESTING SITE

	BOUT REPORTS I DASHBOARD				ING SIT	•				LOGIN ^A REGISTE
				State wise Outcome	detail of WDC-	PMKSY 2.0				
State	ALL	✓ Get Data								
_	-ALL	Get Data								
Excel										All area in ha.
									Allamo	unts are Rs. in Lakh
				Classification						
S.No.	State	Plot Area	Cultivable Wasteland	Degraded Land	Rainfed	Forest Land	Others	Net Sown Area	Grossed Cropped Area	Total Income
1	2	3	4	5	6	7	8	9	10	11
1	ANDHRA PRADESH	425				425		325.49	345.68	163.716
2	ARUNACHAL PRADESH									0
3	ASSAM	4908				4908		3931.20	4254.20	2,223.375
4	BIHAR	8941				8941		3964.00	6928.00	2,739.553
5	CHHATTISGARH									0
6	GUJARAT									0
8	HARYANA	234				234		23.00	23.00	3.082
9	HIMACHAL PRADESH	1837				1837		563.00	563.00	7.364
10	JHARKHAND	1007				1007		000.00	000.00	0
11	KARNATAKA	2553				2553		868.00	1388.00	4,368.671
										-
12	KERALA									0
13	MADHYA PRADESH	6996				6996		3657.00	7579.20	70,512.74
14	MAHARASHTRA									0
15	MANIPUR	802				802		351.03	351.03	350.106
16	MEGHALAYA									0
17	MIZORAM	2502				2502		979.00	1054.00	5,277.606
18	NAGALAND									0
19	ODISHA									0
20	PUNJAB	50				50				0
21	RAJASTHAN	0				0				0
22	SIKKIM									0
23	TAMIL NADU									0
24	TELANGANA									0
25	TRIPURA									0
26	UT of JAMMU AND KASHMIR									0
27	UT of LADAKH									0
28	UTTARAKHAND									0
29	UTTAR PRADESH									0
30	WEST BENGAL									0
	Total	29,248	0	0	0	29,248	0	14,661.72	22,486.11	85,646.213

Digital India Power To Empower

11. 11 Format OT3- State wise List of training Created at SLNA/WCDC/PIA and WC Level



Watershed Development Component-Pradhan Mantri Krishi Sinchayee Yojana 2.0 - MIS Department of Land Resources (भूमि संसाधन विभाग) (TESTING SITE) <u>Digital India</u> Ministry of Rural Development (ग्रामीण विकास मंत्रालय) Government of India (भारत सरकार) ★ #ABOUT BREPORTS IN DASHBOARD - BITES - DOCUMENTS - CONTACT US -TESTING SITE JLOGIN & REGISTER



Excel												
			SLN	IA	wci	ю	PI/	١	wo		To	tal
S.No.	State Name	Financial Year	Total no. of Training conducted	Total no. of Persons trained	Total no. of Training conducted (4+6+8+10)	Total no. of Persons trained (5+7+9+11)						
1	2	3	4	5	6	7	8	9	10	11		13
1	BIHAR	2022	15	246	11	127	9	60	16	36	51	469
2	MANIPUR	2022	2	22	0	0	9	113	0	0	11	135
3	PUNJAB	2022	1	10	1	5	0	0	0	0	2	15
		Grand Total	18	278	12	132	18	173	16	36	64	619

11. 12 Format OT5- State wise details of Livelihood Activities for the Asst-less Person

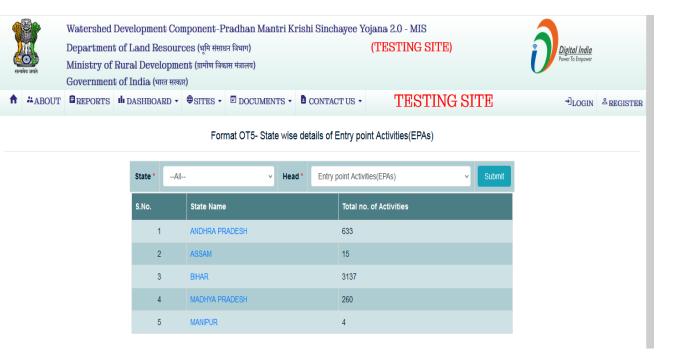
	57.												
9		Watershe	d Develop	oment C	omponent-	Pradhan Man	tri Krish	i Sincha	yee Yo	jana 2.() - MIS		
		Departme	nt of Lan	d Resou	ırces (भूमि संस	ग्राधन विभाग)				(TEST	FING SITE)	
() स	्र ्म मेव जपते	Ministry o	of Rural D	evelopn	1 ent (ग्रामीण वि	वेकास मंत्रालय)							
		Governme	ent of Indi	a (भारत सर	कार)								
ħ	ABOUT **	REPORTS	III DASHB	OARD -	\oplus SITES •	DOCUMENT	s • 🖻 co	NTACT U	s •	T	ESTING	SITE	
					F	ormat OT5- Stat	e wise det	tails of Liv	elihoo	d Activiti	es for the Assi	t-less Person	
				State *	All			Head *	Livelih	ood Activit	ies for the Asst-le	es Person	 Submit
				Juic	7 11			neuu	Livenin	oou notint		5551 615611	
				S.No.	Stat	e Name	Total no. Activitie				Total no. of b	eneficiaries	
								S	c	ST	Other	Total	Women
			- 1	1	ANDHRA PRA	DESH	1026	336	0)	699	772	1035
				2	BIHAR		174	106	8	33	114	303	102
							221	282	2	000	328	000	402
				3	MADHYA PRA	NDESH	221	202	2	266	320	806	402

11. 13 Format OT5- State wise details of Production System



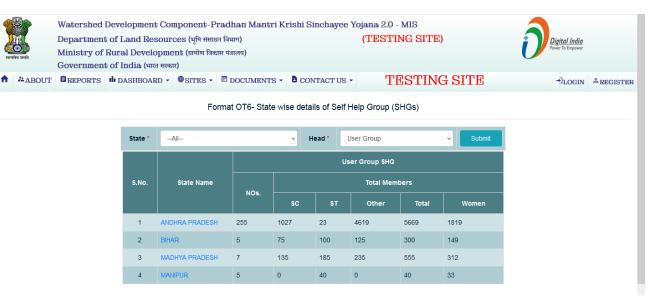
State * --All--Head * Production System v Total no. of State Name Total no. of beneficiaries Activities Other Total Women 1 ANDHRA PRADESH 14214 4219 12164 0 9995 12397 2 BIHAR 109 50 78 165 293 237

11. 14 Format OT5- State wise details of Entry point Activities (EPAs)



Format OT5- State wise details of Production System

11. 15 Format OT6- State wise details of User Group (UGs)



11. 16 Format OT6- State wise details of Self Help Group (SHGs)

E COL	*	W	atershed	Deve	орт	ent (Comp	poner	nt-Prad	han M	antri Kris	hi Sincha	yee Y	ojana 2.0	MIS												1					
			epartment											(TEST	NGS	SITE)									í		Nigital Ind wer To Empow	ia			
a de la composición de la comp	ा जावते		inistry of overnment						ण विकास मे	रालय)																		nia ni biliyon				
	ABOUT										Basser			TESTI	NO	отп	הזר														ULOGIN &	0
	ABOUT D	REPOR	TS III DAS	HBOA	RD +	ΦSI	TES	. 0	DOCUME	INTS *	CONTA	crus •		16911	NG	511	. в														ULOGIN 4	REGIST
													Form	at OT6- Stai	te wise	e deta	ils of S	elf Hel	p Group	(SHGs))											
						1	St	tate *	-Al	-			-		v		Head *		Self Help	Group(S	HG)			Su	bmit							
						Ne	wly o	created	I SHG							ï	Existin	g create	ed SHG					1	otal (N	ewly cr	eated S	HG + E	cisting cr	eated SH	IG)	
								Tr	otal Memi	bers								T	otal Memi	bers								То	tal Memb	ers		
lo.	State Name	NOs.	Total Revolving Fund (in Rs.)		ST	. Of	her	Totai	Women	Thrift & Credit	No. of SHG members having PM	No. of Fedrated SHG	NOs.	Total Revolving Fund (in Rs.)		ST	Other	Total	Women	Thrift & Credit	No. of SHG members having PM	No. of Fedrated SHG	NOs.	Total Revolving Fund (in Rs.)		ST	Other	Total	Women	Thrift & Credit	No. of SHG members having PM	No. of Fedrated SHG
1	2	3	4	5	6	i	7	8		10	11			14	15	16		18	19	20	21	22		24	25	26		28		30	31	
	ANDHRA PRADESH												238	1220005	442	3	2049	2494	2493	229	2205	229	238	1220005	442	3	2049	2494	2493	229	2205	22
	ASSAM												9	1025277	35	35	154	224	102	8	55	8	9	1025277	35	35	154	224	102	8	55	
	BIHAR	5	64104	1500	660) 1	50	2310	1050	3	75	1	10	17685	1319	823	699	2841	720	6	1000	4	15	81789	2819	1483	849	5151	1770	9	1075	
	KARNATAKA	1	2		1	1	1	3	1	0	1	0	1	22	2	2	2	6	2	0	2	0	2	24	3	3	3	9	3	0	3	
	MADHYA PRADESH	3	3000	60	60	0	75	195	102	2	160	1	7	1150	190	280	370	840	425	4	480	3	10	4150	250	340	445	1035	527	6	640	
	MIZORAM												3	65000	0	22	0	22	17	3	1	2	3	65000	0	22	0	22	17	3	1	
	RAJASTHAN												1	15000	1	5	4	10	3	1	4	0	1	15000	1	5	4	10	3		4	

11. 17 Format OT4- State wise details of Farmer Producer Organisation (FPOs)

Reality staff	Department of Land Reson Ministry of Rural Develop Government of India (भारत स	urces (भूमि र ment (ग्रामीण रकार)		(TESTING SITI		Digital India Free To Empower	A REGISTER
			Format OT3- F	PO Report			
State *	Select State		- Submit				
Excel							Back Home
S.No.	State.		New FPO Created			Existing FPO	
S.No.	State.	No.	New FPO Created No. of Farmers Associated with FPO		No.	Existing FPO No. of Farmers Associated with FPO	
S.No.	State.	No. 0			No. 2		
			No. of Farmers Associated with FPO			No. of Farmers Associated with FPO	
1	ASSAM	0	No. of Farmers Associated with FPO 0		2	No. of Farmers Associated with FPO 24	
1	ASSAM BIHAR	0	No. of Farmers Associated with FPO 0 105		2 10	No. of Farmers Associated with FPO 24 1149	
1 2 3	ASSAM BIHAR ANDHRA PRADESH	0 6 0	No. of Farmers Associated with FPO 0 105 0		2 10 3	No. of Farmers Associated with FPO 24 1149 38	
1 2 3 4	ASSAM BIHAR ANDHRA PRADESH MADHYA PRADESH	0 6 0 6	No. of Farmers Associated with FPO 0 105 0 580		2 10 3 10	No. of Farmers Associated with FPO 24 1149 38 913	

11. 18 Format OT2- List of Account Created at WCDC Level

partment of Land Reso inistry of Rural Develop wernment of India (भारत स EPORTS की DASHBOARD -	nent (ग्रामीण विकास मंत्रालय)	(TES	STING SITE) 👔	Digital India
overnment of India (भारत स				Digital India Power To Empower
			(
EPORTS I DASHBOARD •				
	♥SITES •	CONTACT US •	ESTING SITE	→]LOGIN [≜] REGI
	Lis	t of Account Created At WCE	DC Level	
	Type of User * WCDC - State *	All States V	View Report	
Excel PDF				
S.No.	State Na	ame	District Name	
1	2		3	
1	ANDHRA PRADESH	A	Alluri Sitharama Raju	
		A	Anakapalli	
		Ą	ANANTAPUR	
		A	Annamayya	
		c	CHITTOOR	
		н	KURNOOL	
		И	Vandyal	
		F	Parvathipuram Manyam	
	S.No. 1	Excel PDF S.No. State N 1 2	Excel PDF S.No. State Name 1 2 1 ANDHRA PRADESH	Excel PDF S.No. State Name 1 2 3

11. 19 Format OT2- List of Account Created at Project (PIA) Level

स्वमेव जपते	Departme Ministry o	nt of Lan of Rural D	oment Componen d Resources (भूमि evelopment (प्रामीण क (भारत सरकार)	संसाधन विभाग)	hi Sinchayee Yojana 2.0 - MIS (TESTING SITE)	ĺ	Digital India Power To Empower
ABOUT	REPORTS	III DASHE	OARD - SITES	DOCUMENTS - C	ONTACT US - TESTING SITE		→LOGIN [≜] REGIS
				List of a	Account Created At Project Level		
		Excel	Type of Use	er* PIA v State* All	States	/ Report	
		S.No.	State Name	District Name	Project Name For which permission given	Account Holder Name	
		1	2	3	4	5	
		1	ANDHRA PRADESH	Alluri Sitharama Raju	Alluri Sitharama Raju-WDC - 1 /2021-22	CH SRIKANTH	
					Total Projects:1	Total Users:1	
				Anakapalli	Anakapalli-WDC - 1 /2021-22, Anakapalli-WDC - 2 /2021-22	A Sarath Kumar	
					Total Projects:2	Total Users:1	
				ANANTAPUR	ANANTAPUR-WDC - 2 /2021-22, ANANTAPUR-WDC - 7 /2021-22	M.Sreevidhya	
					ANANTAPUR-WDC - 3 /2021-22, ANANTAPUR-WDC - 1 /2021-22	M.Pedda Eswaraiah	
					ANANTAPUR-WDC - 6 /2021-22, ANANTAPUR-WDC - 4 /2021-22, ANANTAPUR-WDC - 5 /2021-22	R.Raja	

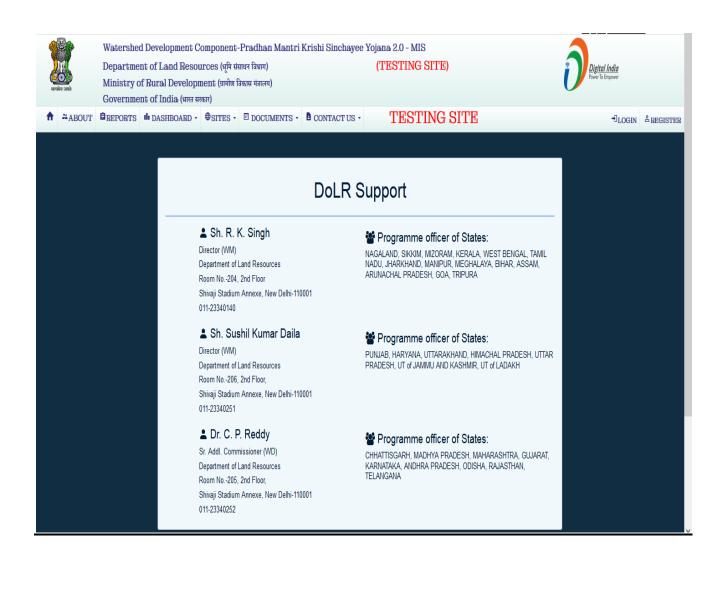
11. 20 Format OT1- To View Best Practices/Innovations/Success Stories Uploaded by States

Ŷ	3				Krishi Sinchayee	Yojana 2.0 - MIS	3
ere Rec	भूमि • ग्रे	Ministry o	ent of Land Resou of Rural Developi ent of India (भारत स	nent (ग्रामीण वि		(TESTING SITE)	Digital India Power To Enpower
ŧ	ABOUT	BREPORTS	III DASHBOARD -	-JLOGIN ^{&} REGISTER			

Format OT1- To View Best Practices/Innovations/Success Stories uploaded by States



12. DoLR Support



13. NIC Support

